

AN-Najah National University Faculty of Engineering and Information Technology Urban Planning Engineering Department

Graduation Project
" Planning of Student Housing /
AN-Najah National University"

Done by: Sujood Batta

Presented to: Dr.Ali Abd-Alhameed

Dr.Zahra'a Zawawi

CONTENTS

1. Definition

2. Project justification

3. Vision

4. Site Selection

5. Site Analysis

7. The Concept and Design



It is residential complex where there are reasons for rest, tranquility and academic atmosphere, where the student lives and combines the family and the hotel, but it differs from the nature of its members and nature service.

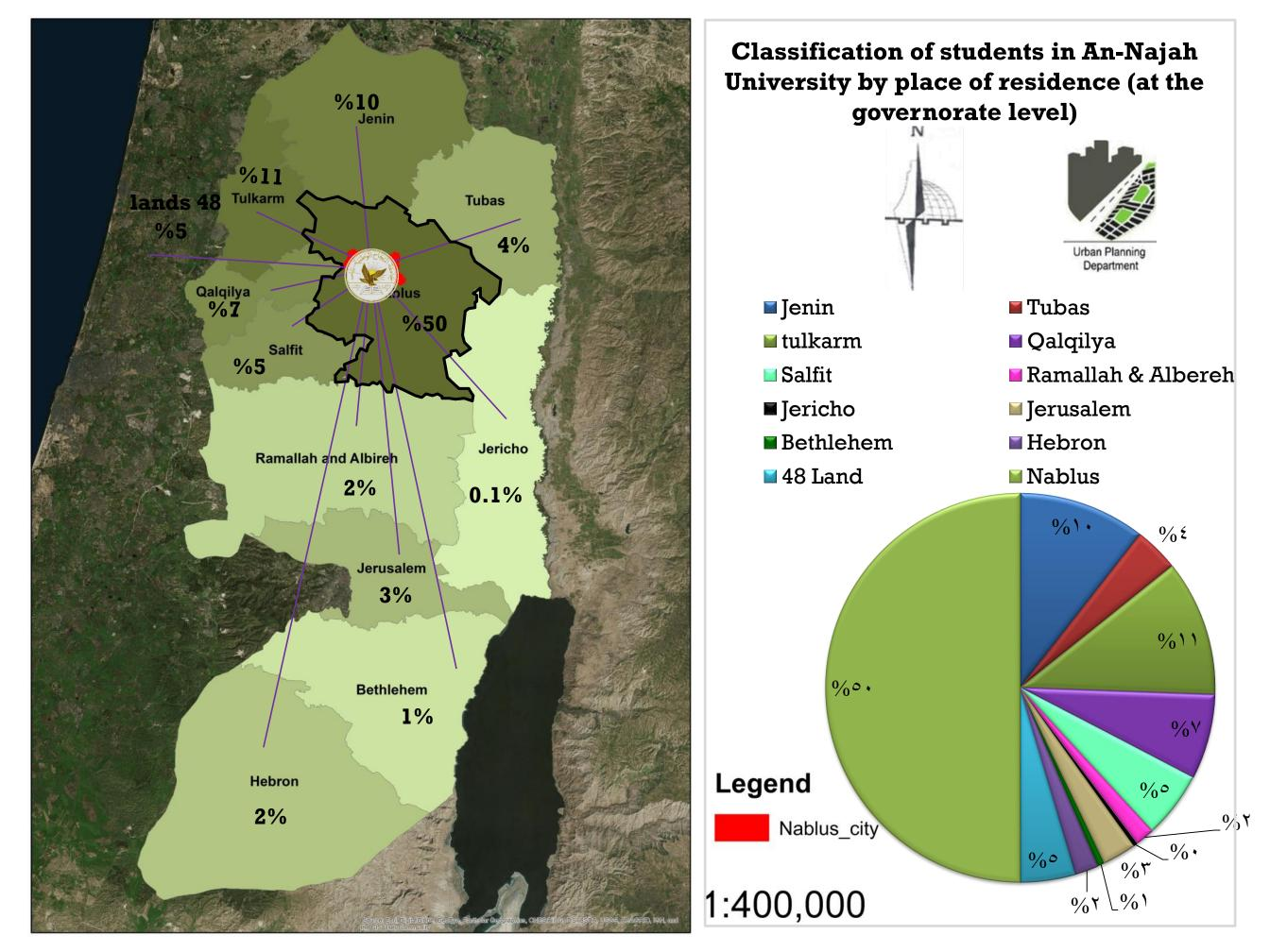


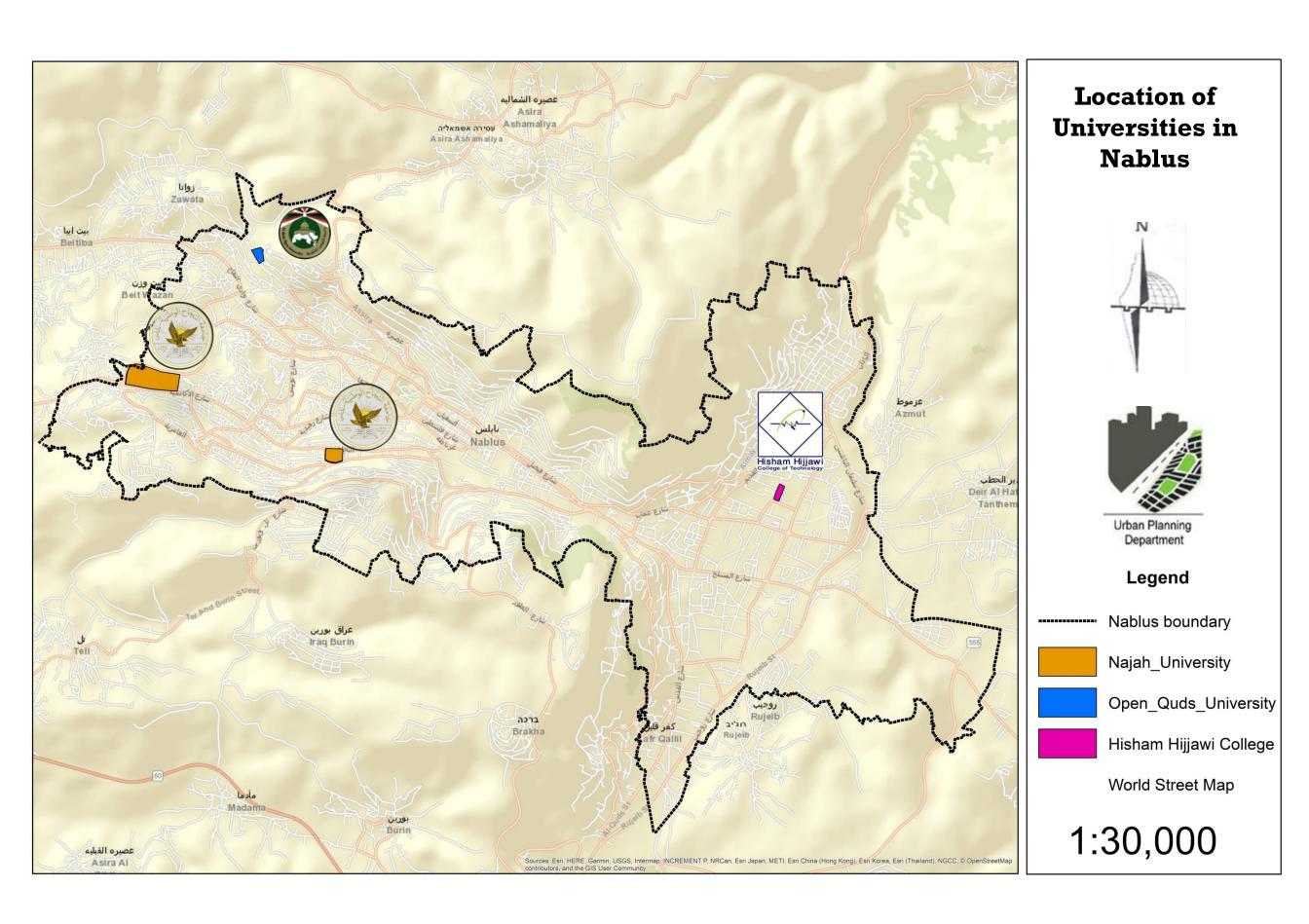
Project justification

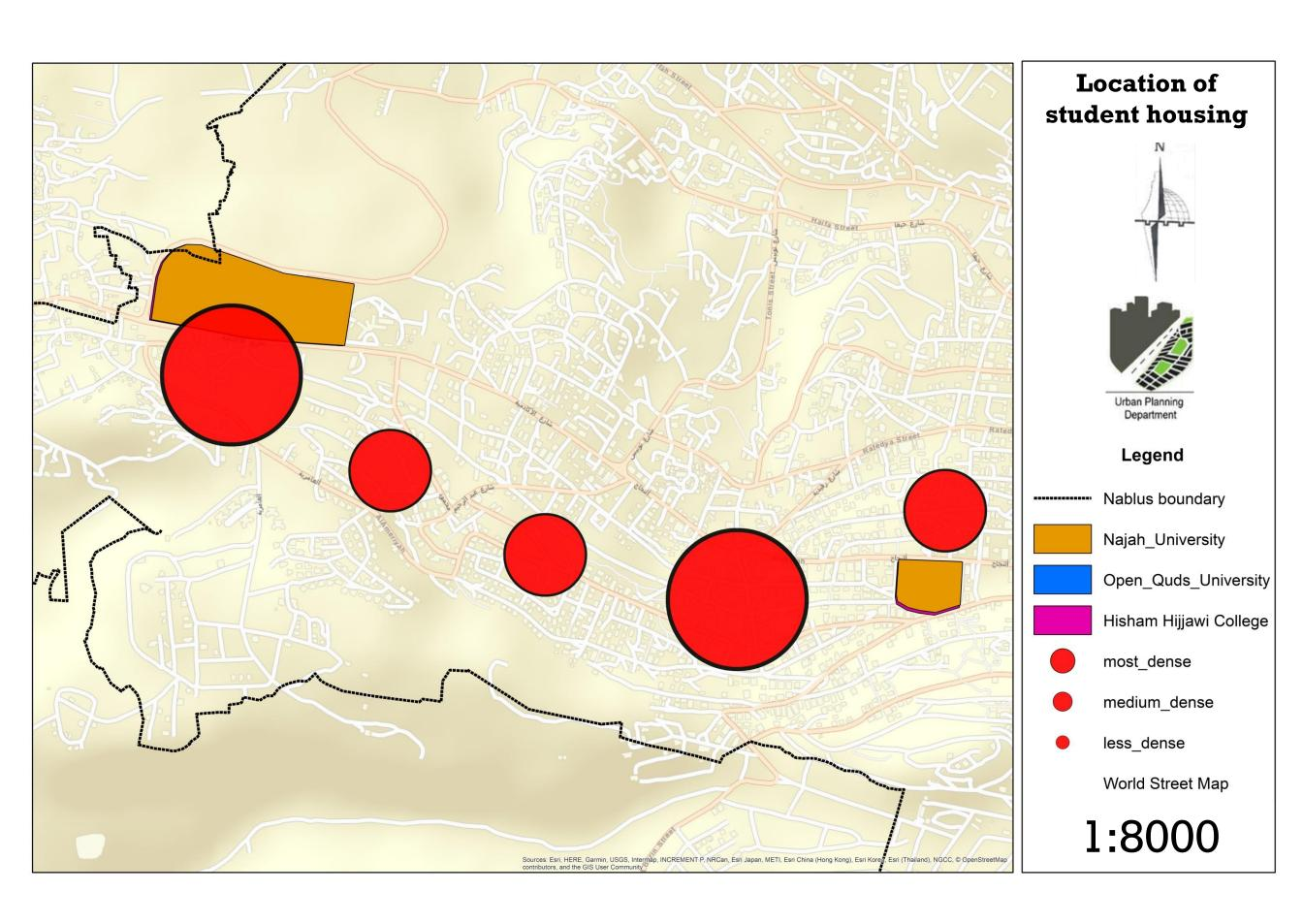
Until now there is no specific experience related to student housing complex as the existing housing is implemented and controlled by the private sector not the university.



Distinguished student housing provides comfort for students and meets their different needs





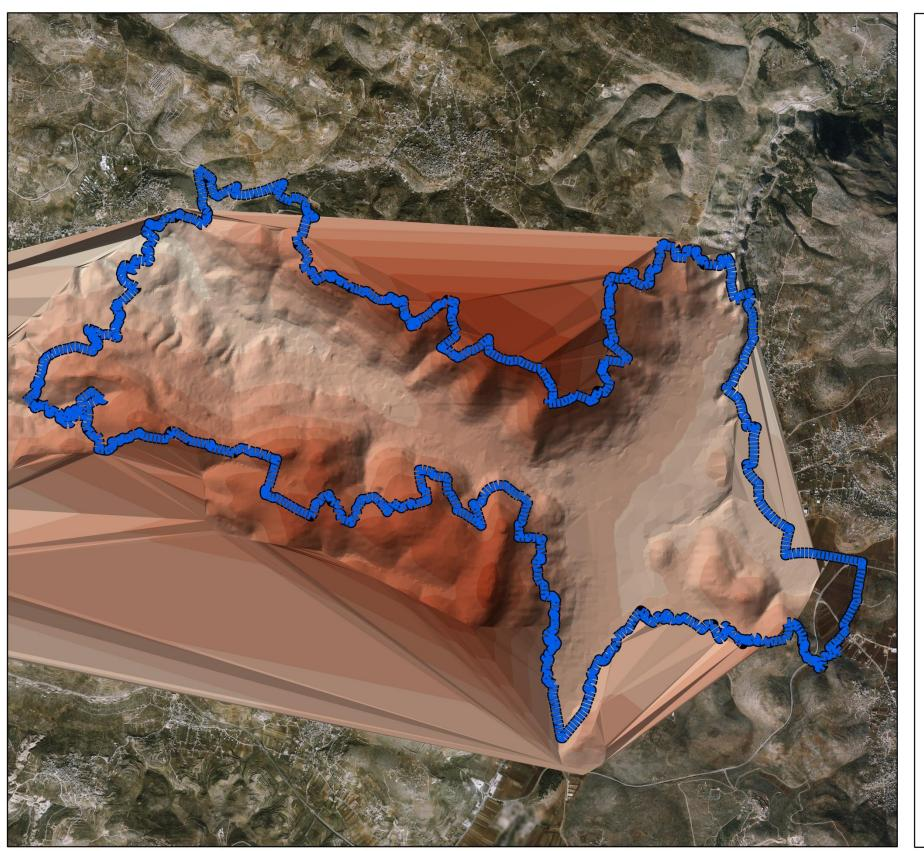




Site Selection

CRITERIA

- 1. The topography
- 2. Far from wadis
- 3. Far from high agricultural value
- 4. Near to University
- 5. Empty parcels
- 6. Proximity to the main road
- 7. Infrastructure availability
- 8. Easy access
- 9. Security
- 10. The area of the site ≥ 100



The Topography of Nablus City



Legend

Nablus boundary
Topography
Elevation

852.222 - 915

789.444 - 852.222

726.667 - 789.444

663.889 - 726.667

601.111 - 663.889

538.333 - 601.111

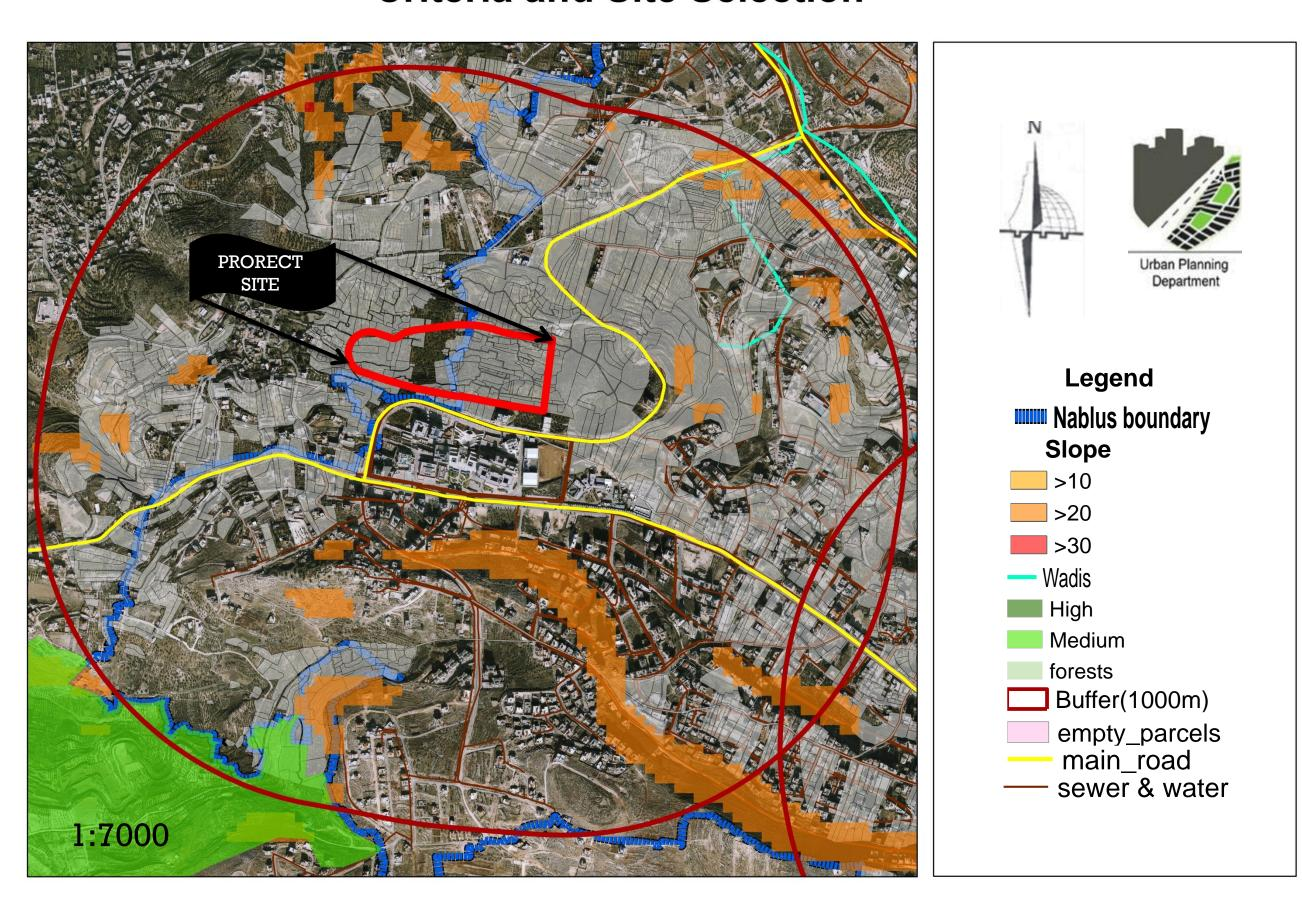
475.556 - 538.333

412.778 - 475.556

350 - 412.778

1:30,000

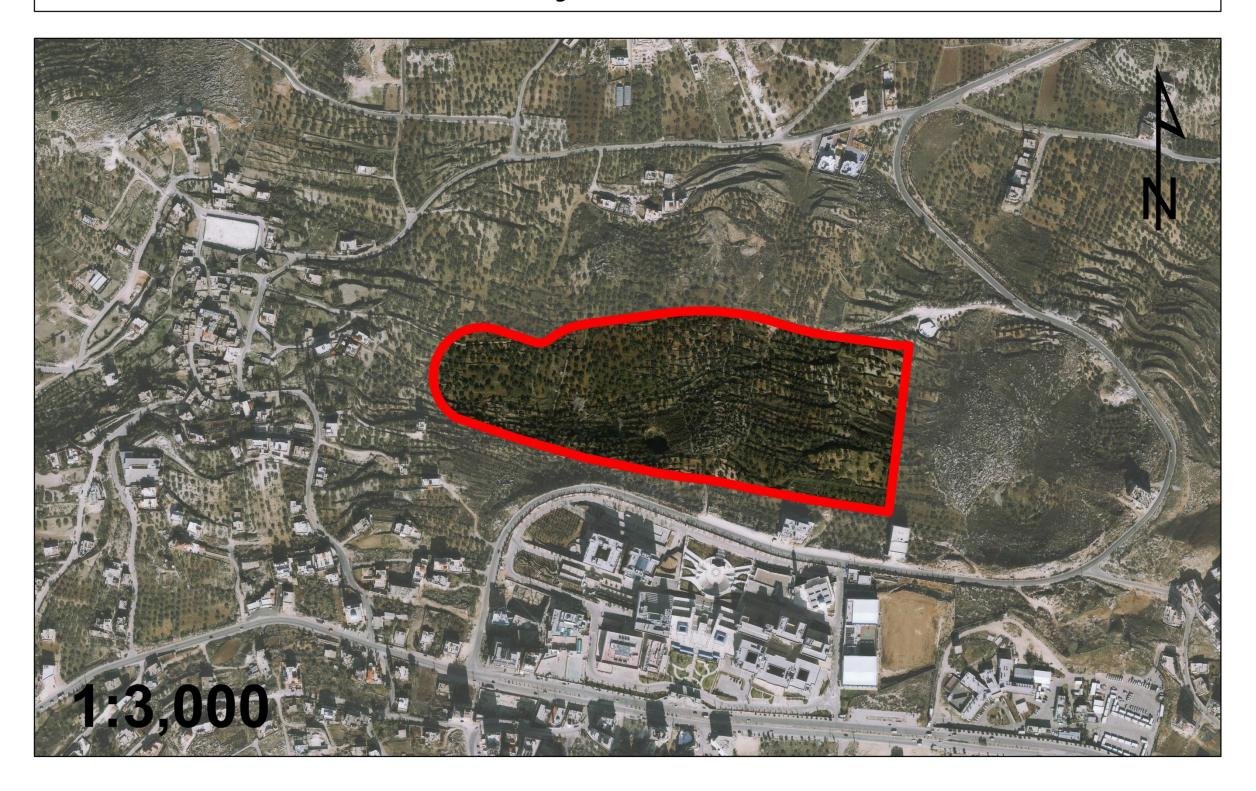
Criteria and Site Selection



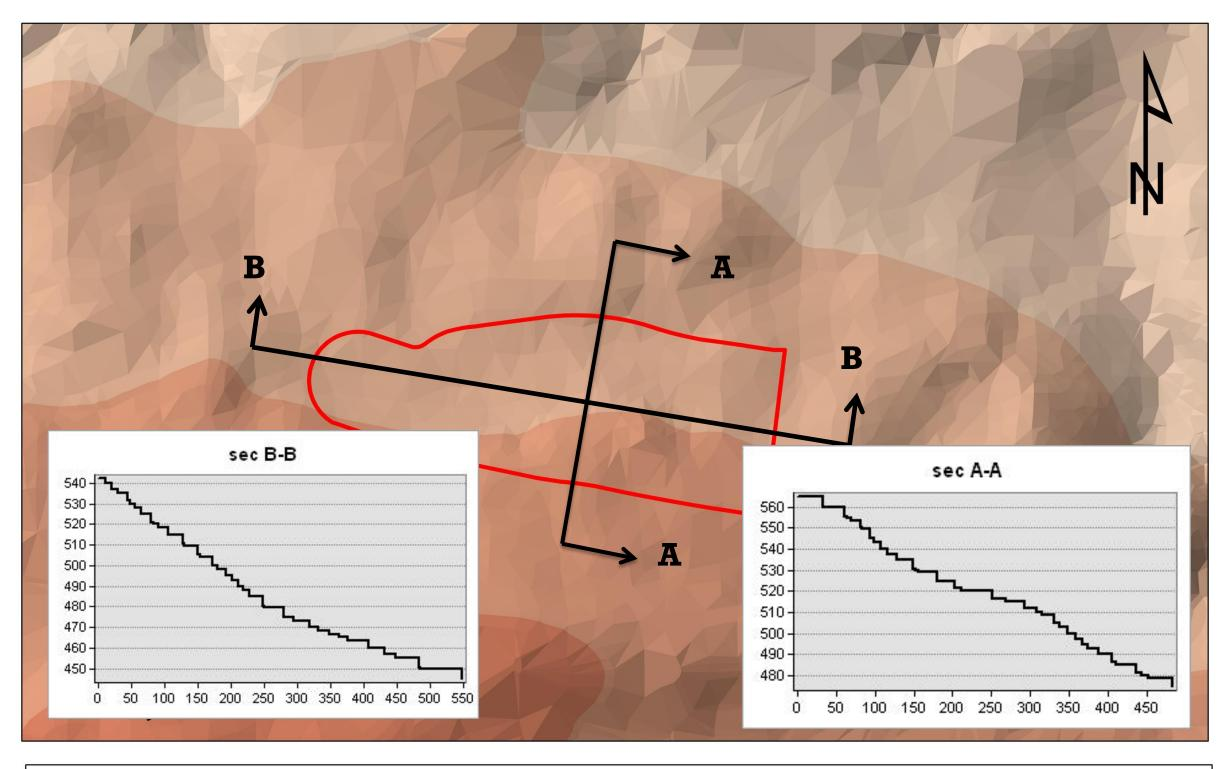



Site analysis

Project Site

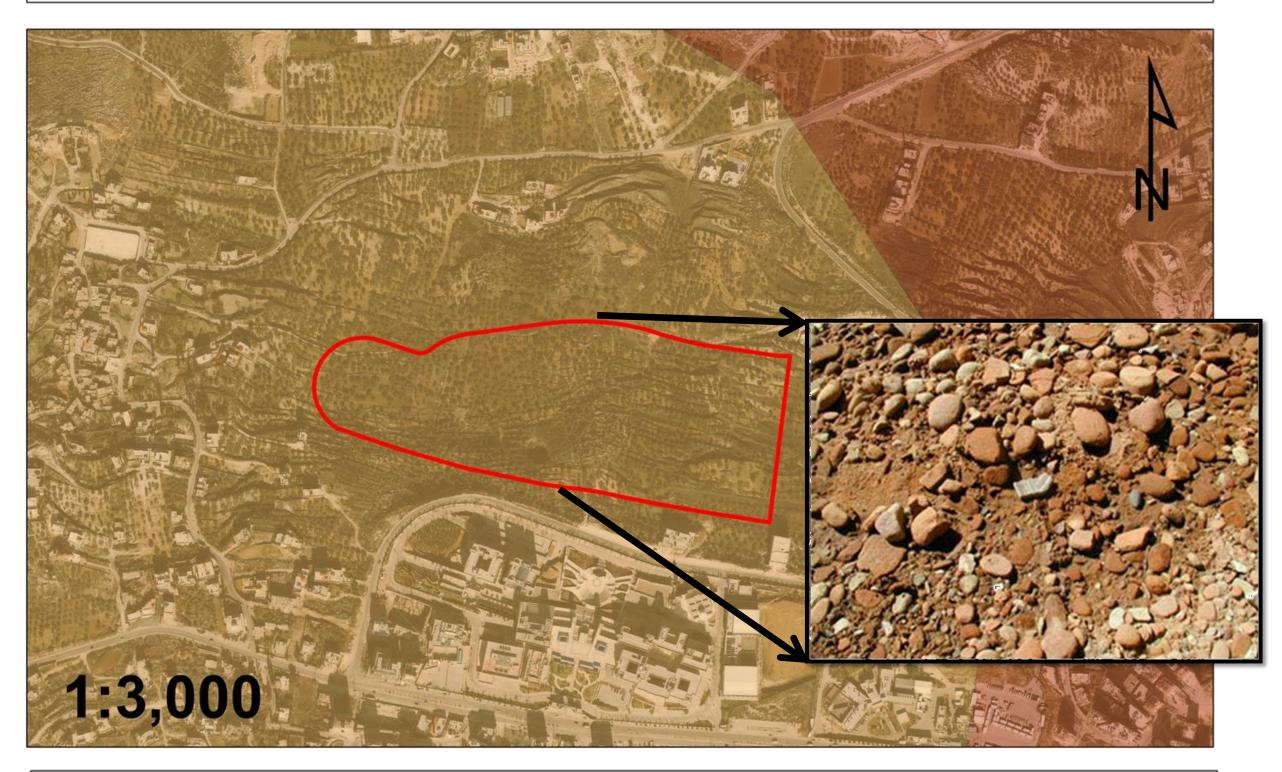


Topography





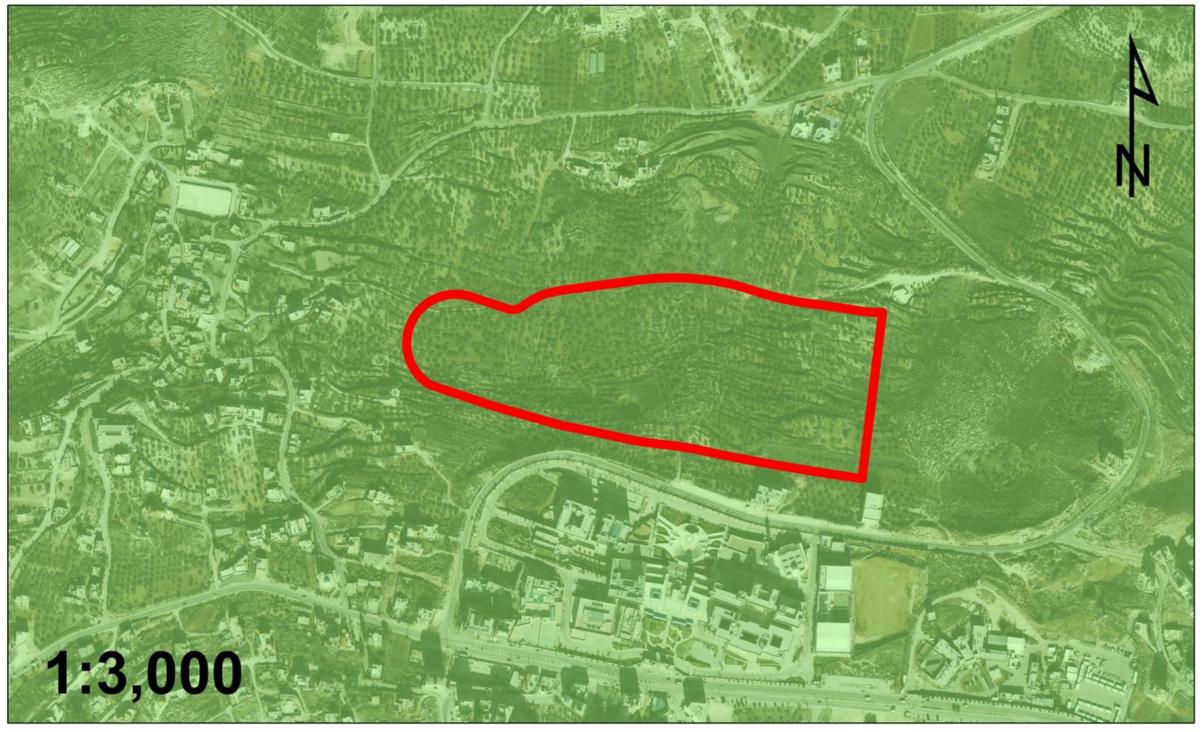
Soil Classification

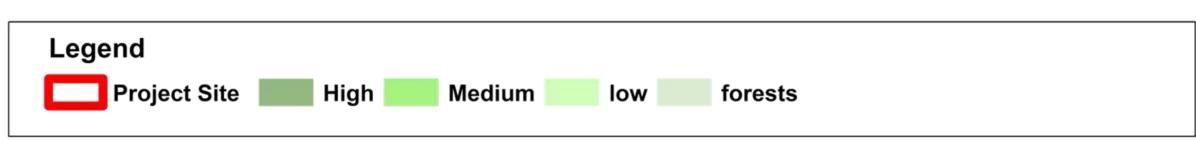




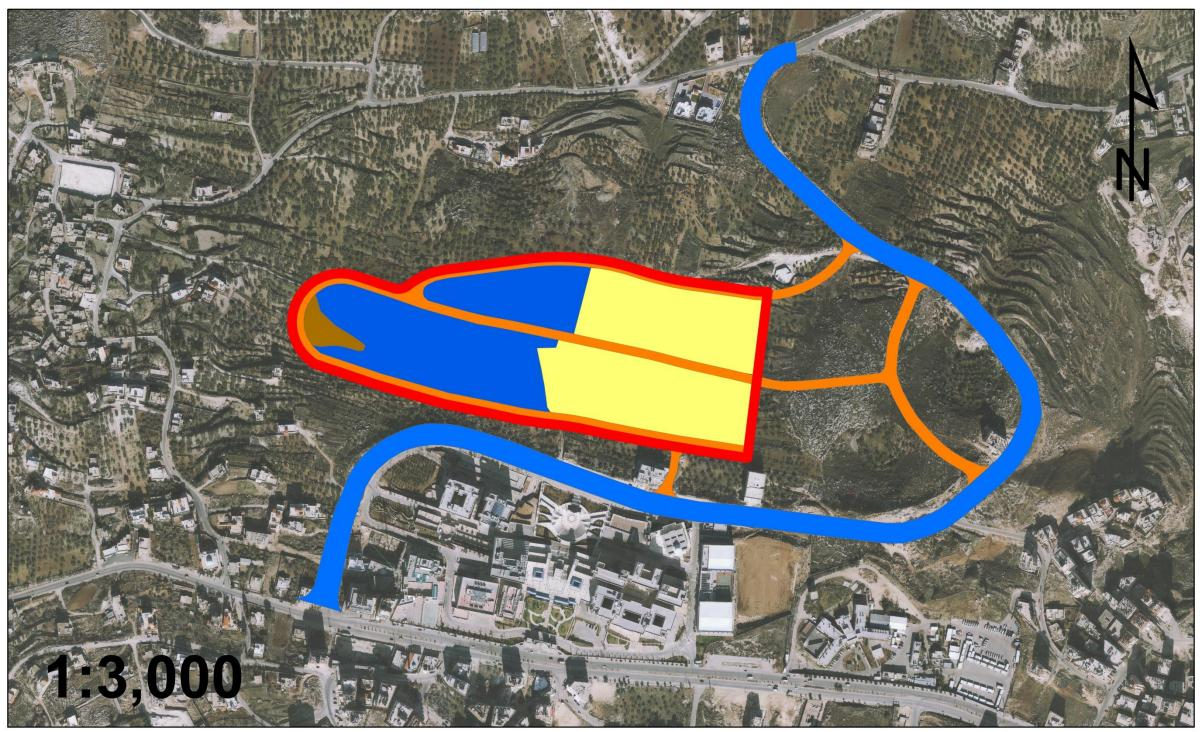
Type of soil in the study area is clay loam(rocky soil) which is good in terms of resistance and can be built directly

Agricultural Value



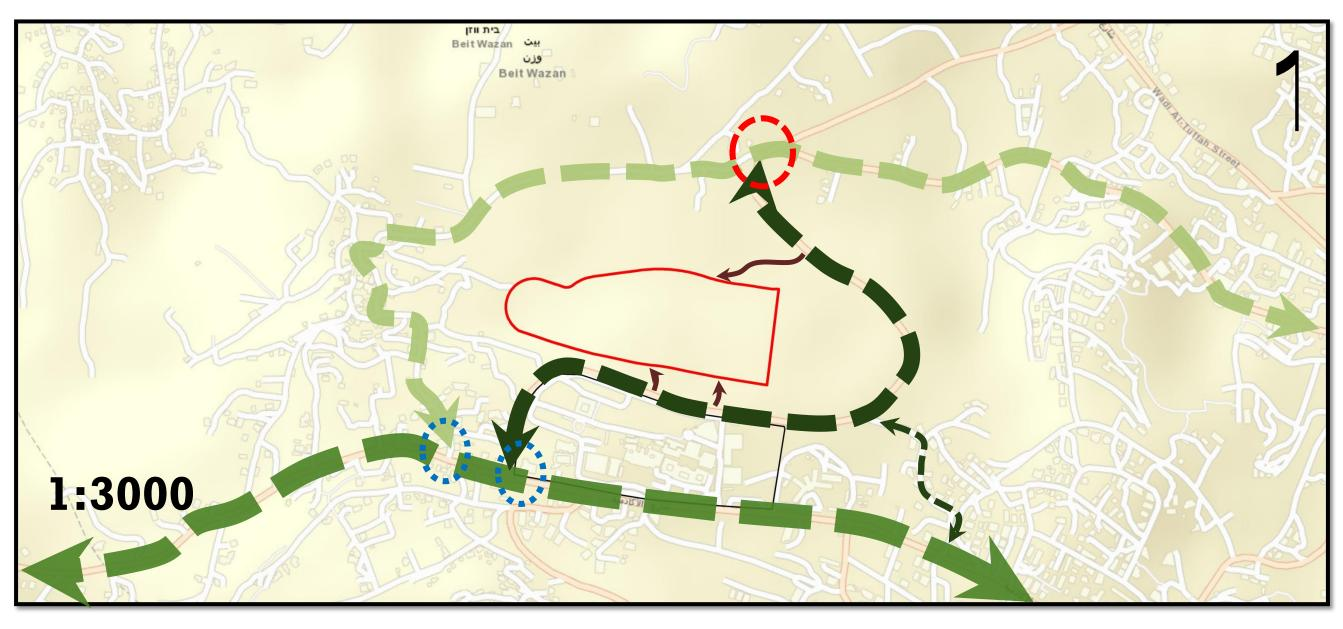


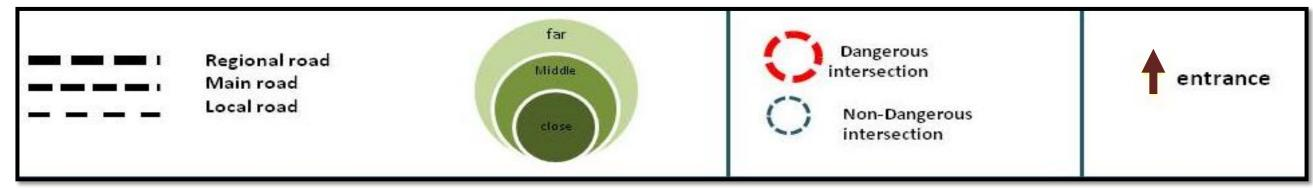
Land Use according to master plan of Nablus city (2013)



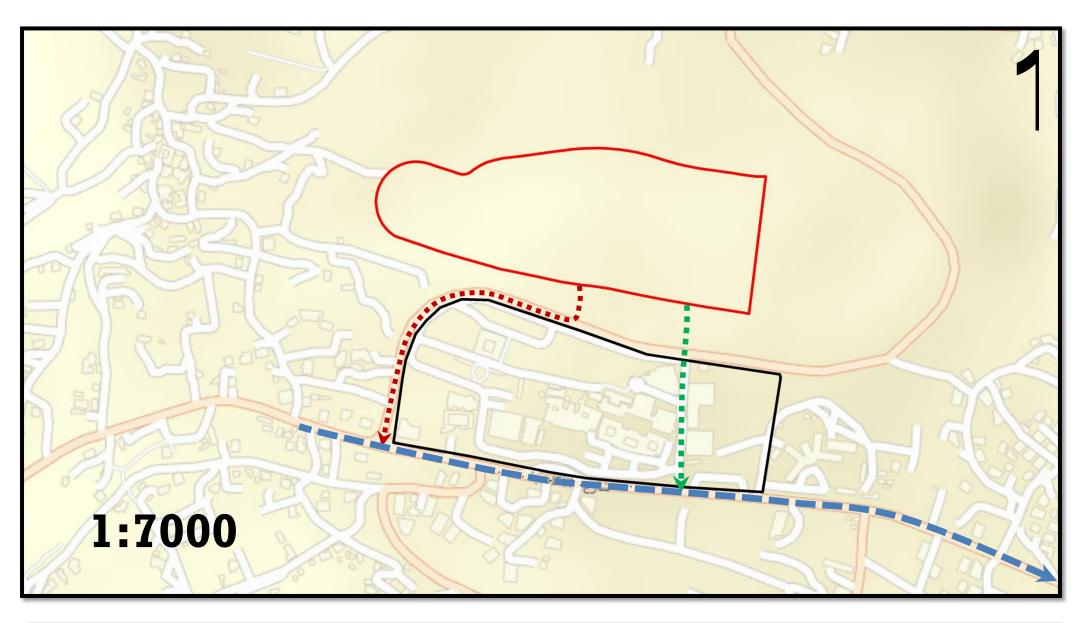


Accessibility



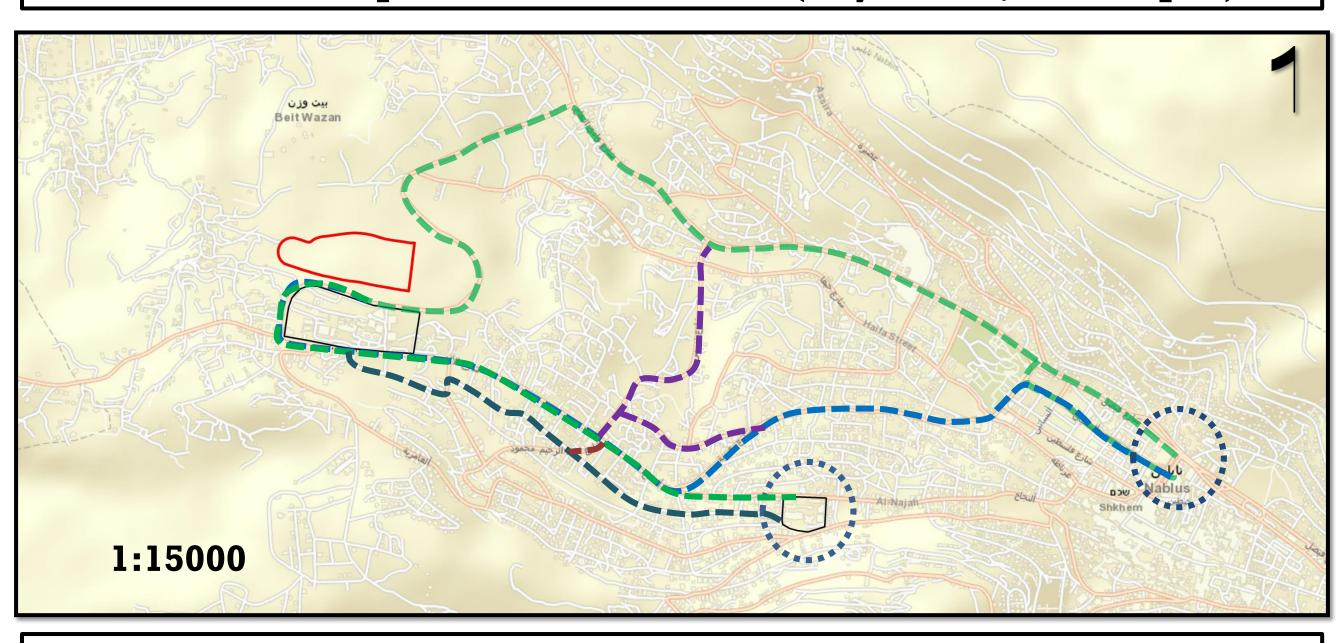


Accessibility to the University street



Legend			
Project Site An-Najah University	University street	Shortway	lon g-w ay

The relationship between the Site and (city center, old campus)



The distance from the site to the city center is 2km and the distance from the site to the old campus is 1 km.



The Concept and Design

The project program and areas

the housing designed on 109 Acres for 1500 student

Girls (65%): 975

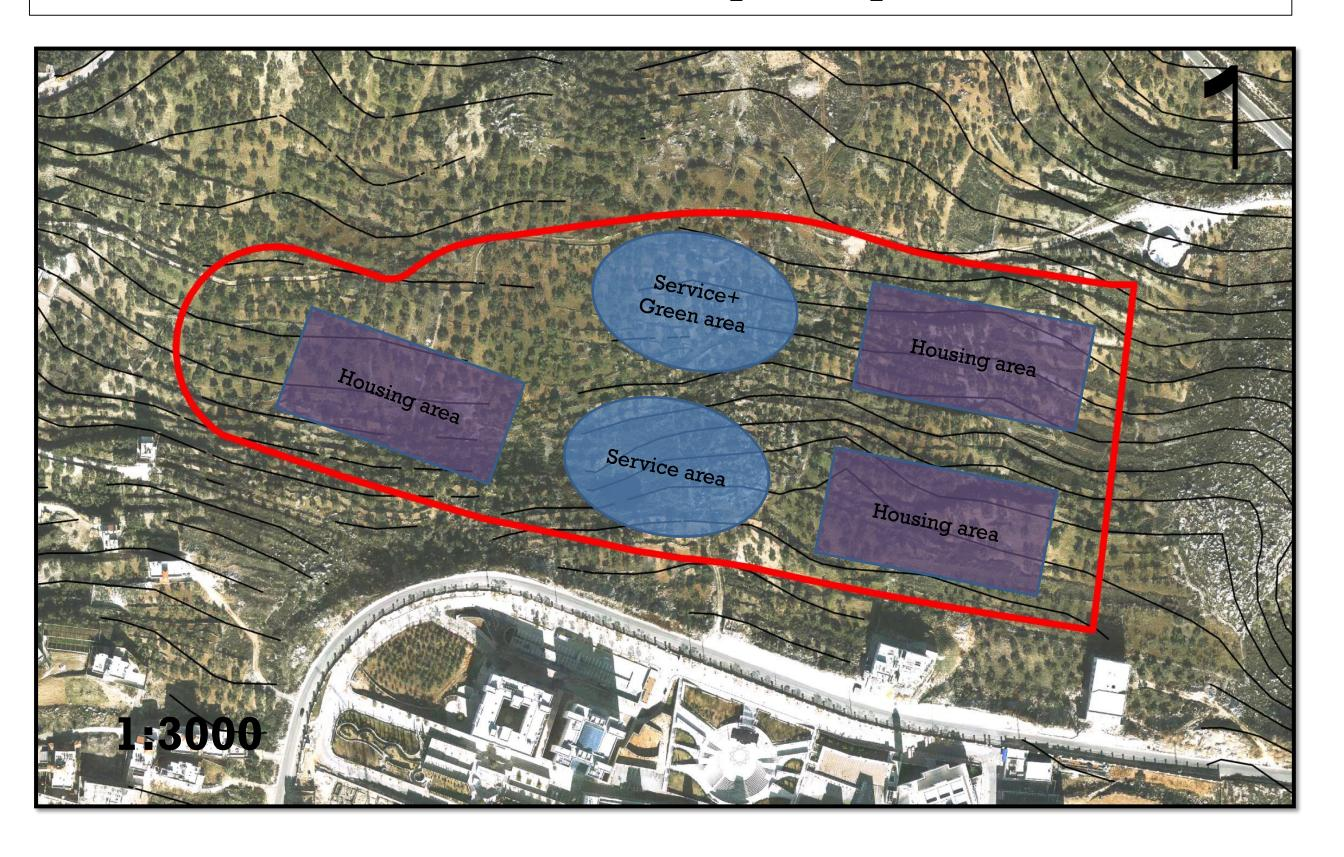
Boys (35%) :525

Zons	Total Area(m^2)	% from the site								
Residental			Girl housing			Boy Housing				
Area	61871.9040	56%	Area (m^2)	%from zons	% from site	Area (m^2)	%from zons	% from site		
			35383.7981	57%	33%	26488.1059	43%	25%		
Service Area	24652.7374	18%	Mair	Main Administrative			Service & Green			
			Area (m^2)	%from zons	% from site	Area (m^2)	%from zons	% from site		
			9273.6251	37%	.2%	15379.1123	63%	15%		

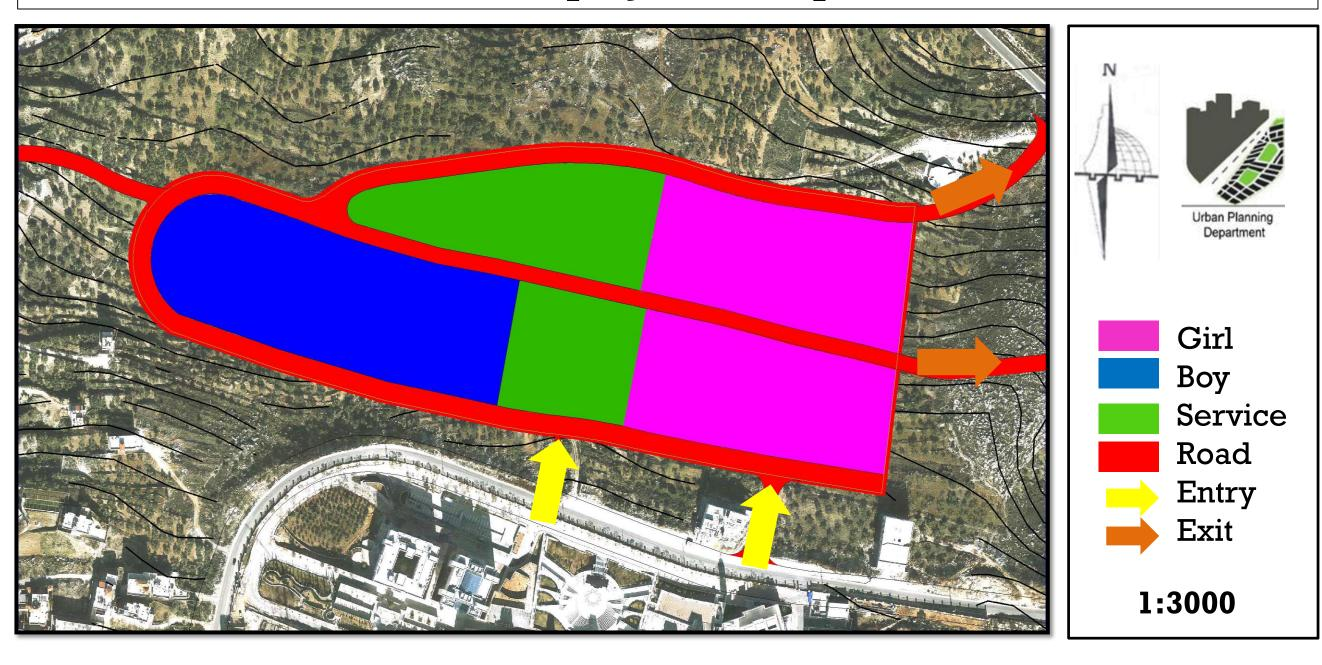
Street network

26%

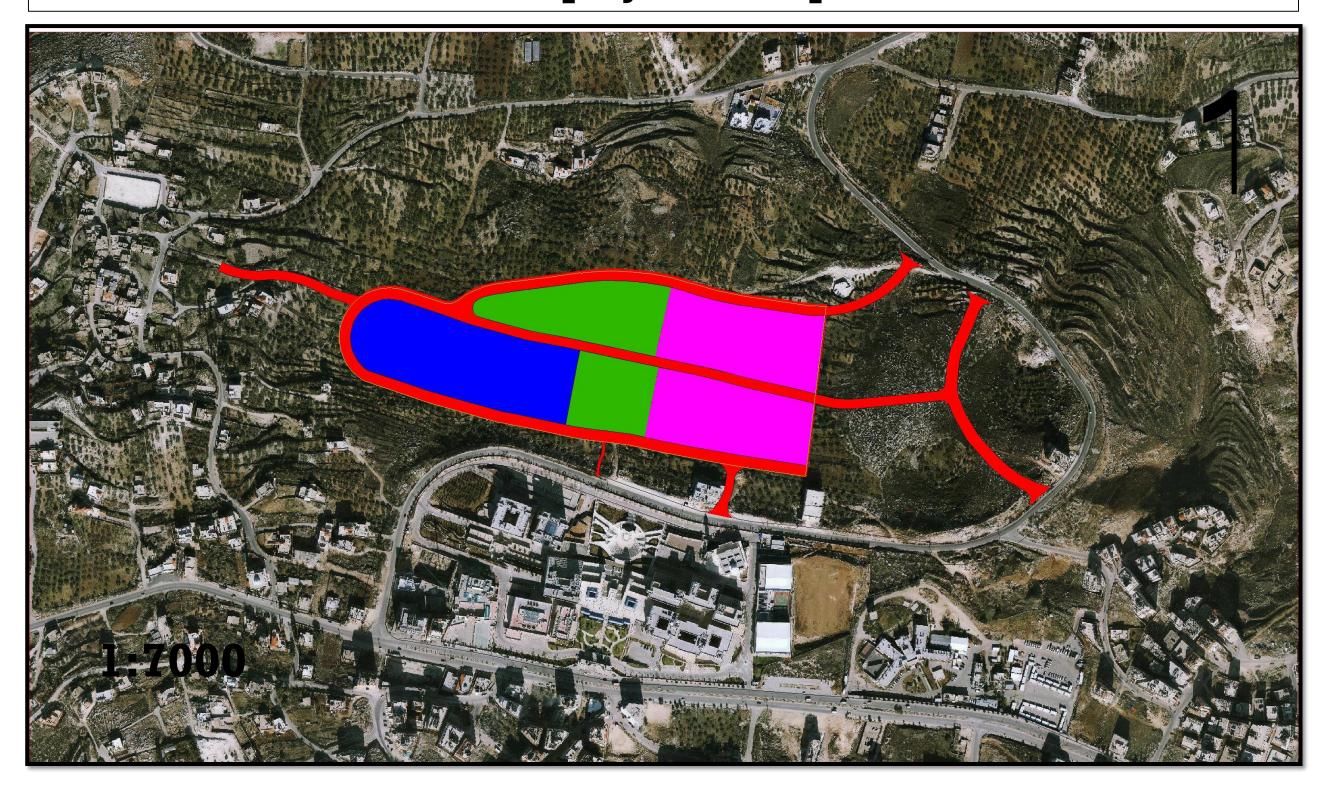
The Land Use map concept



The project concept



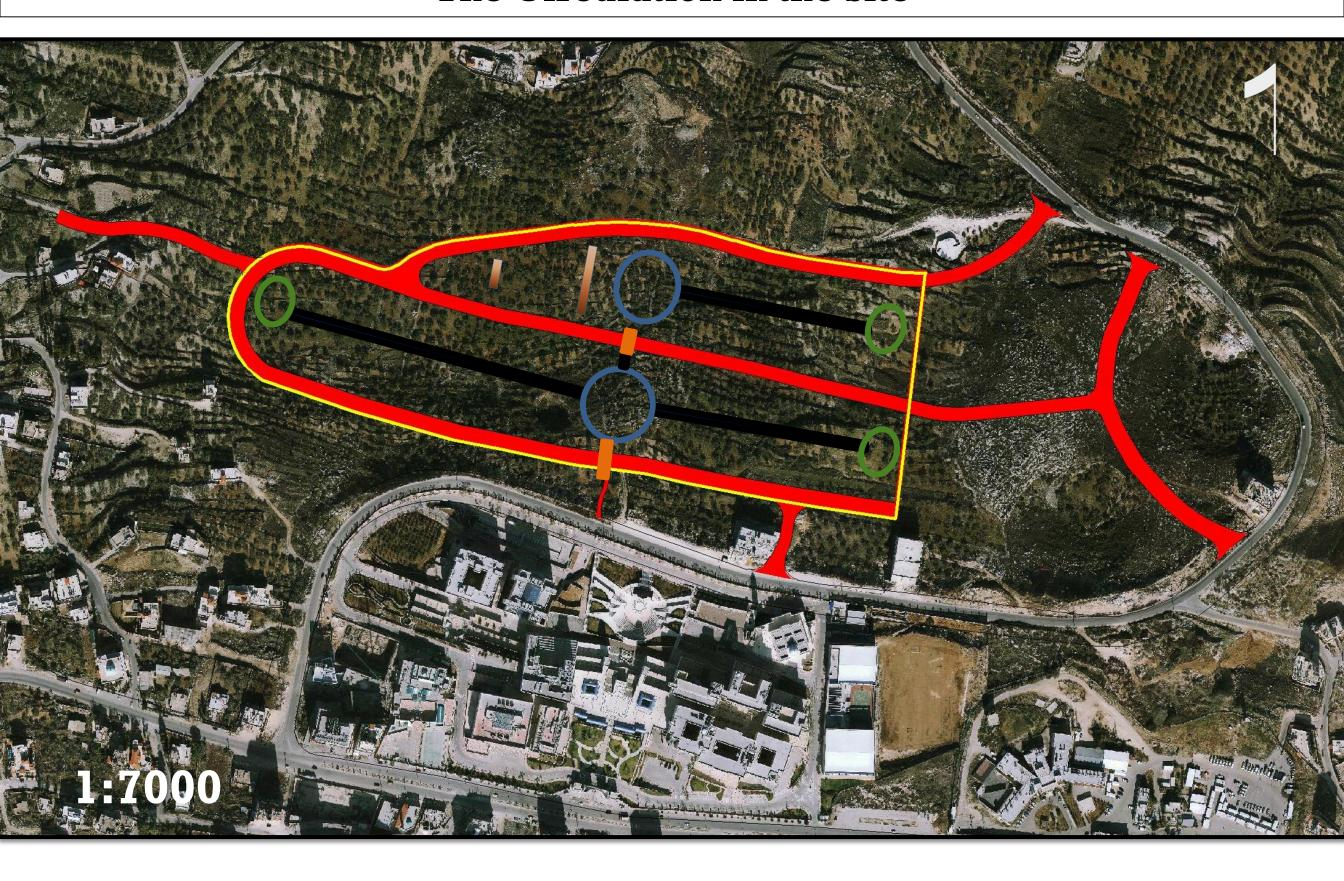
The project concept



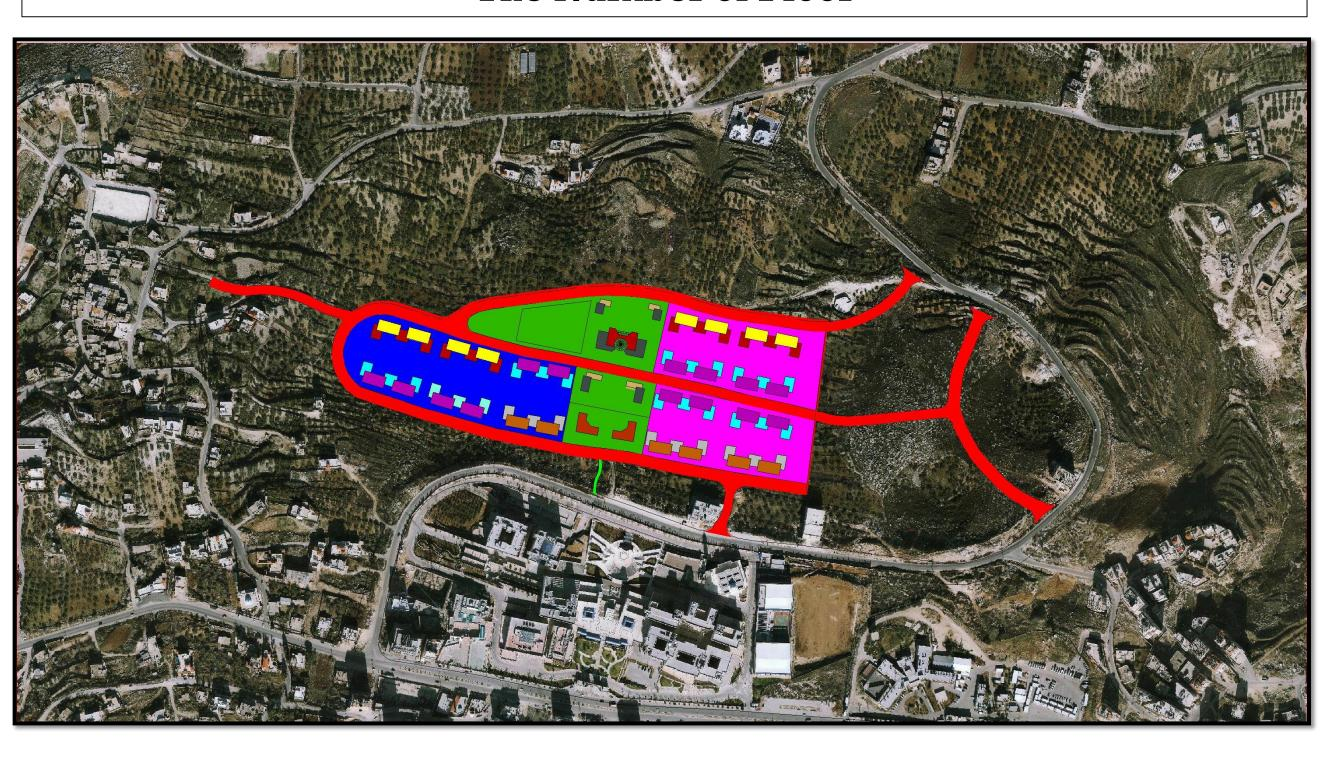
Street network



The Circulation in the site

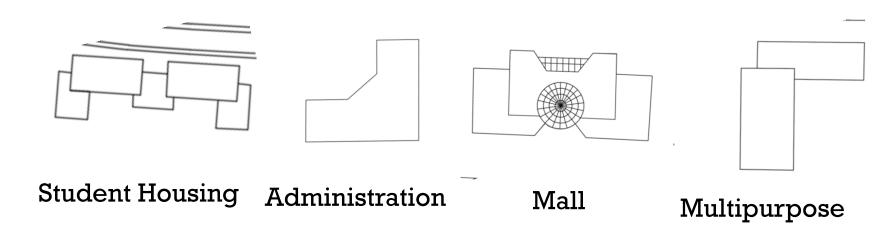


The Number of Floor

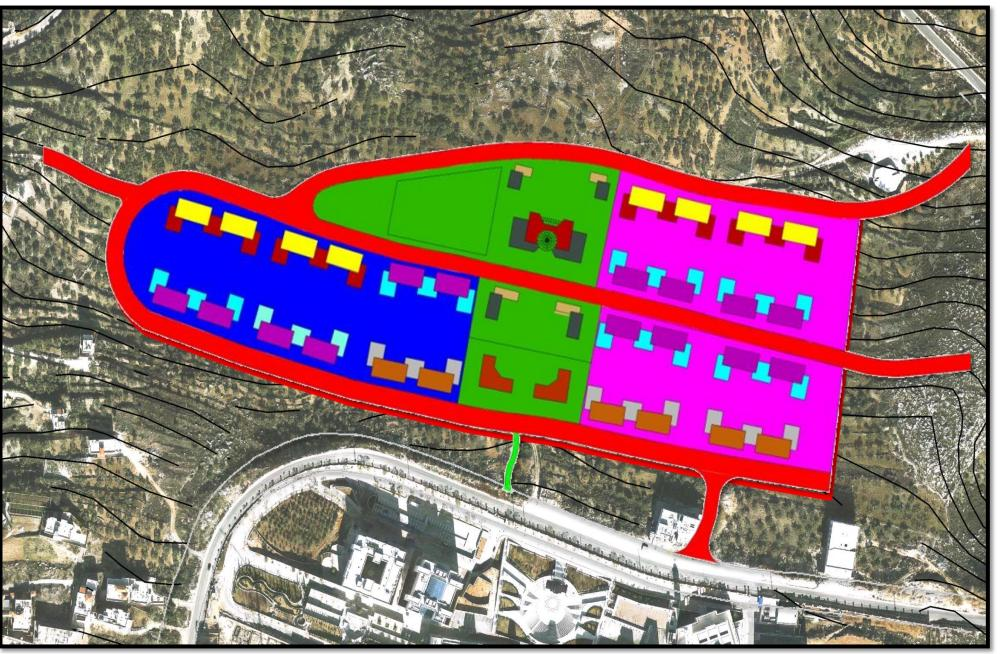


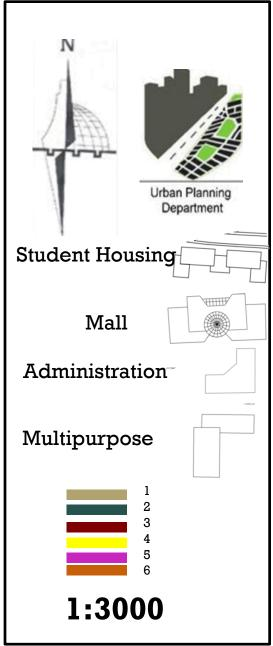
Total area of unit

	Туре	Number of unit	Number of Floor	Number of Apartment/ Area(m^2)		Number of Student in apartment	Area(m^2)
Residental -	Student Housing	8	4 - 6	4	95 m^	3	1299
Public	Administration	2	3	-			430
~	Mall	1	2 - 3	-			1477
Multipurpose	Bank,Library,Mosque	4	2 - 1	-			315
	Shops,Halls,cafiteria					214	
Road	Main Road	-	-	-			22475
Parking	Car Parking			-			730
Sport	Sport Field	-	-	-			4343
Green Area	Garden	_	-	-			1605



The Number of Floor

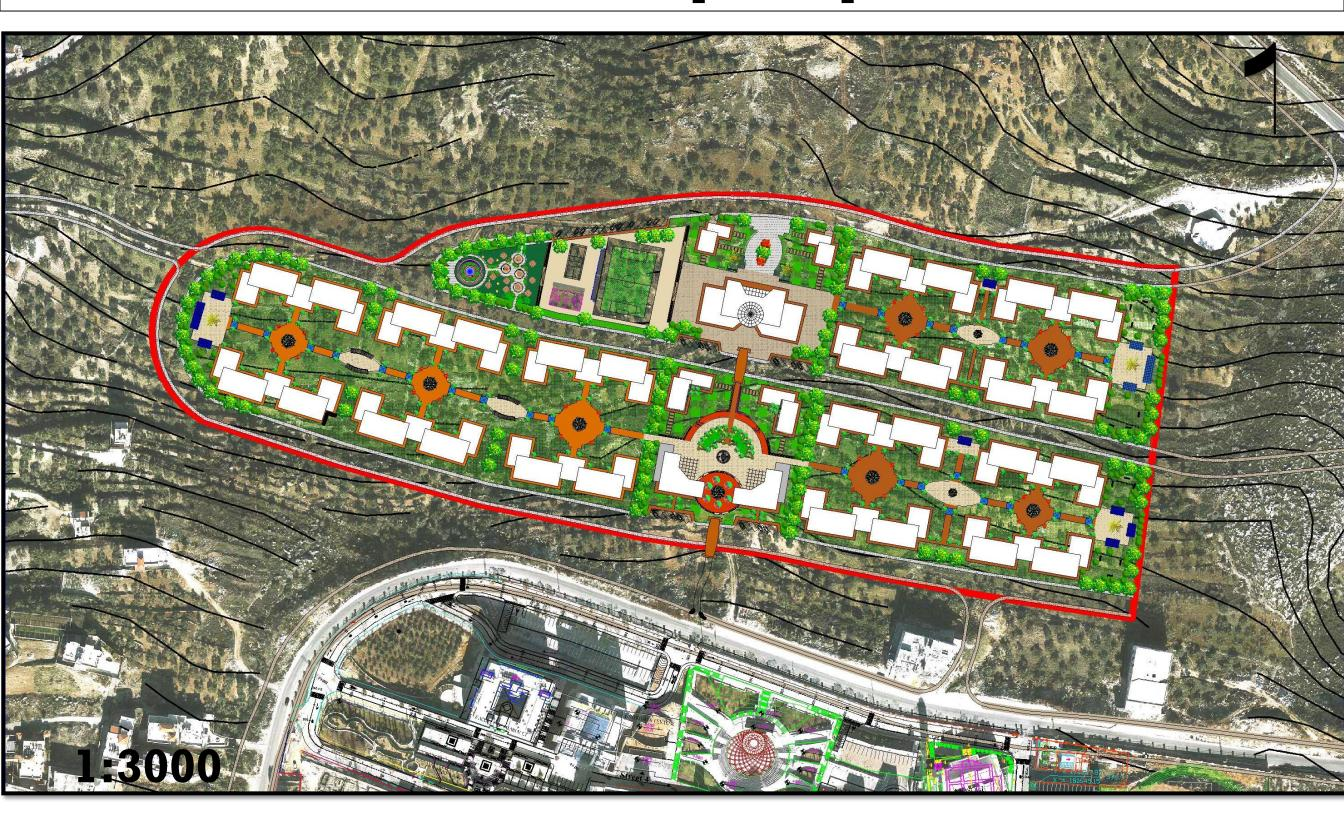




The Masterplan map



The Masterplan map



The Master plan map

