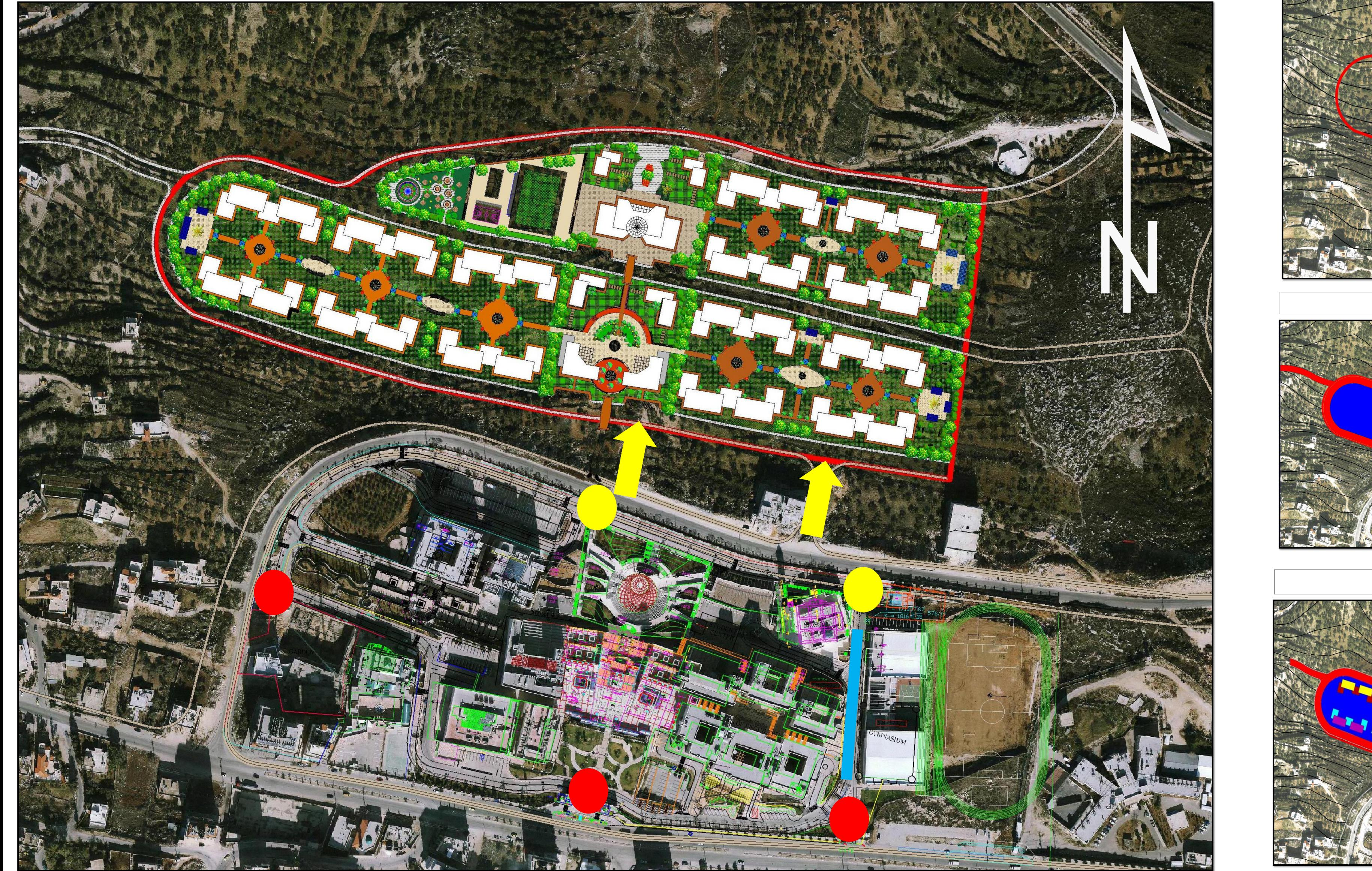
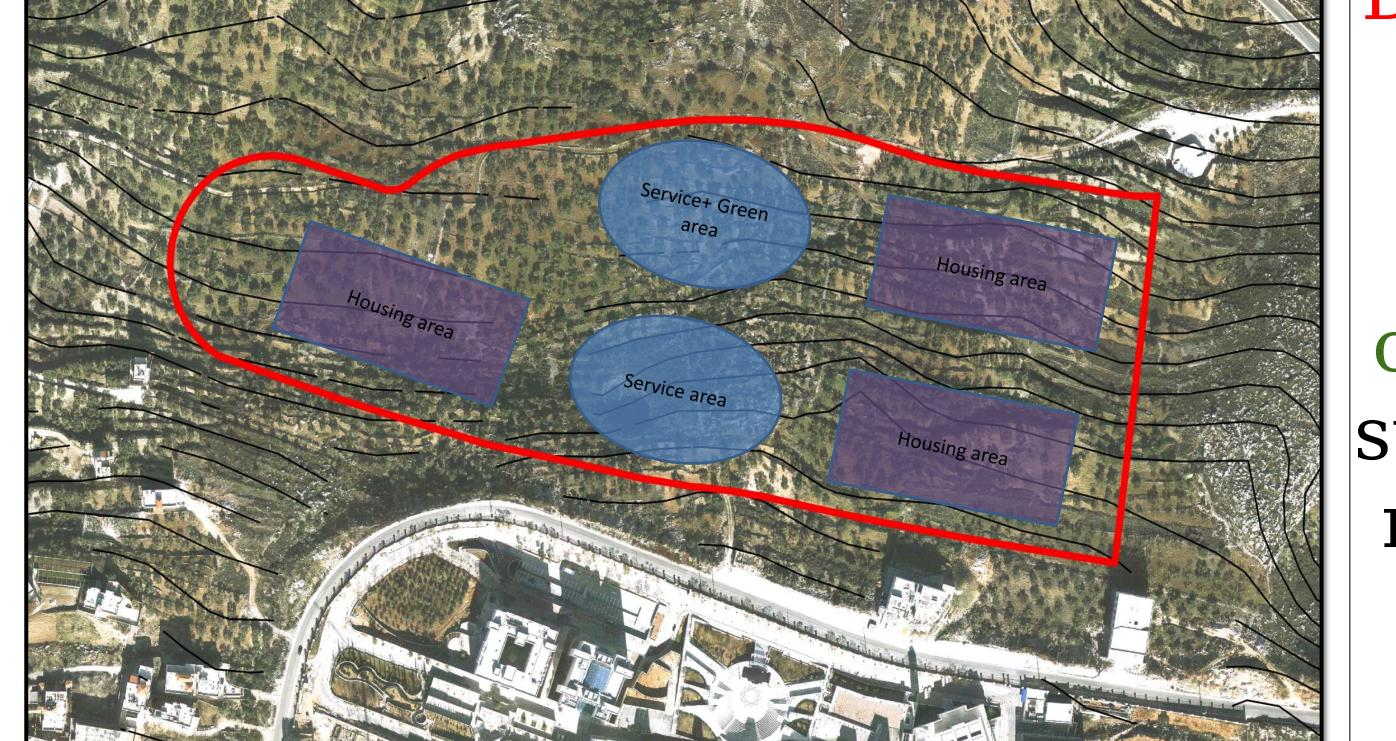


Topograpi

## The Master plan map

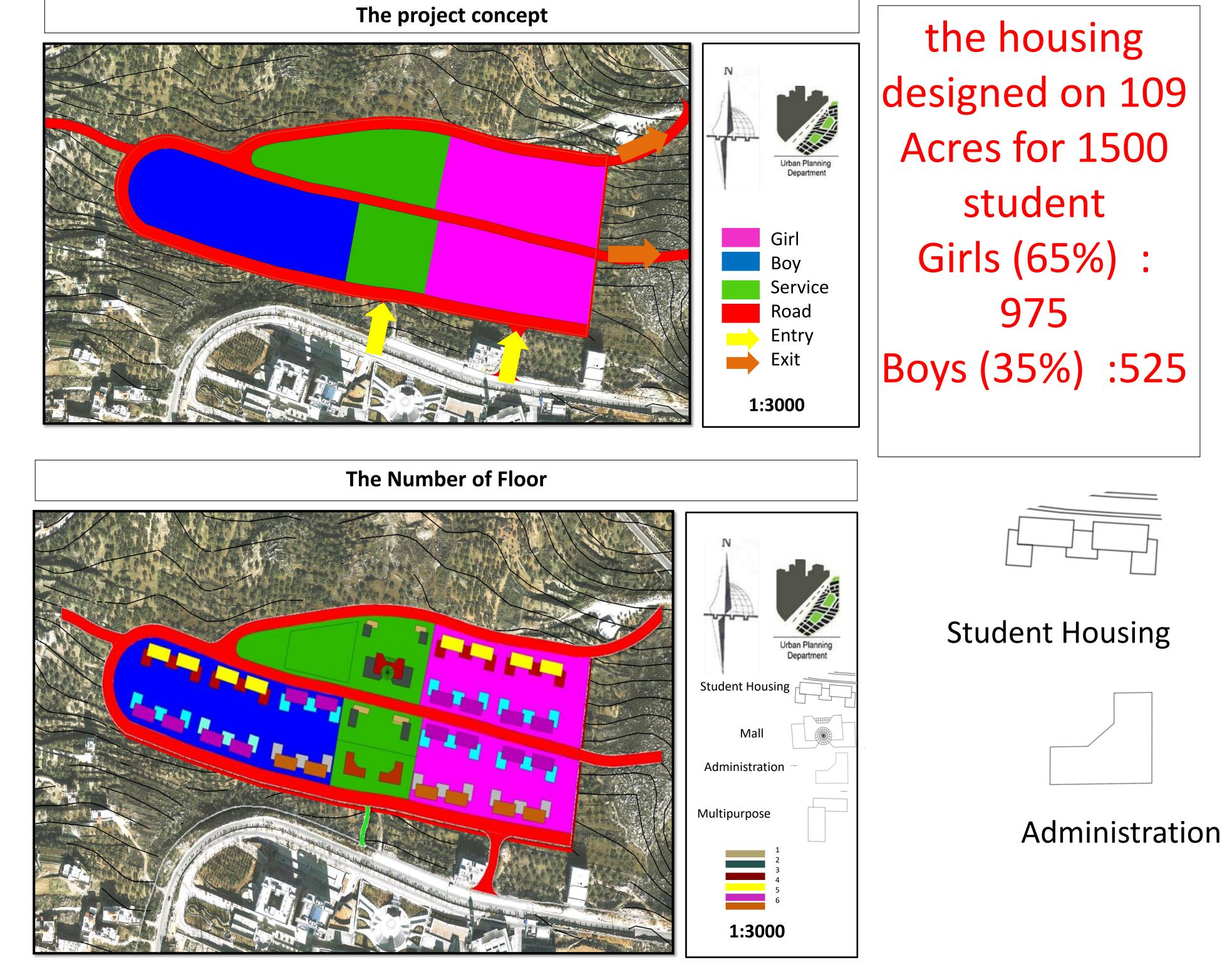
The Land Use map concept	Vicion	
	V 151011	





Sandy loam

Clay



Distinguishe d student housing provides comfort for students and meets their different needs

Urban Planning Department

Type of

soil in the

study

area is

clay

loam(rock

y soil)

which is

good in

terms of

resistance

and can

be built

directly



Supervised by: Dr.Ali Abd-Alhameed, Dr.Zahra'a Zawawi, Eng. Salah Shakhshir, Eng. Lo'a Horany

Done by: Sujood Hussam Batta