

Al-Najah National University Faculty of Engineering Urban Planning Department

Graduation Project 2
" Urban Transport Planning "

Dr. Ali Abd-Alhameed Dr. Zahraa Zawawi

Ala' Ibraheem Ahmad

Qalqiliya city

The contents

- 1 Study area diagnosis
 - 1-qalqilia city importance: "Why qalqilia city for the project!!"
 - 2-Historical expansion of the city of qalqilia.
 - 3- galgilia city expansion during the years.
- 2 Qalqilia city roads Diagnosis
- 3 ANALYSIS AND STRATEGIC PLANNING
 - 1-SWOT Analysis
 - 2-Strength Map
 - 3-Weaknesses map

Main Goals

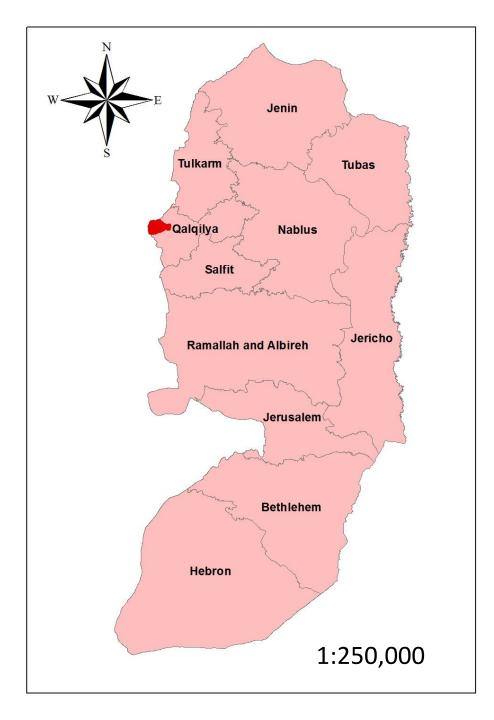
Main needs

Vision statement

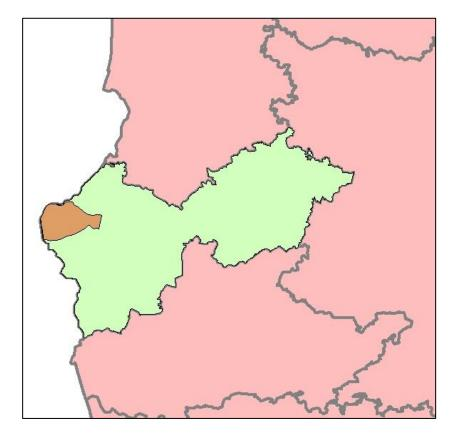
- 4 PLAN PREPARATION AND DETAILED PLANNING
- 5 Conclusion and recommendations

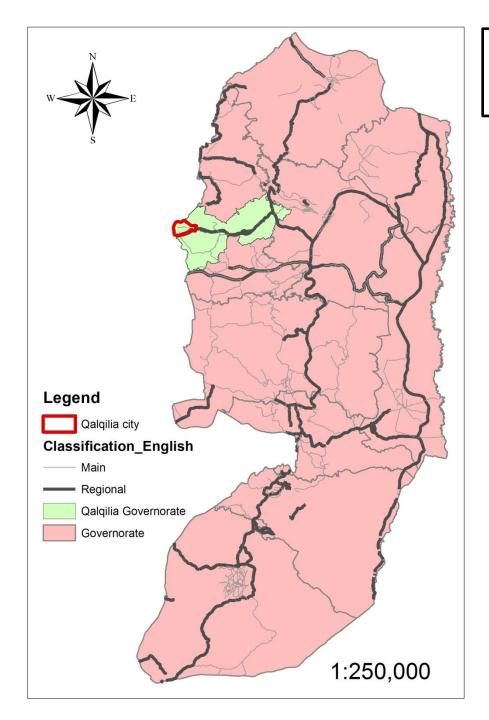
Study area diagnosis

qalqilia city importance: "Why qalqilia city for the project!!"



Qalqilia governorate location according to other West Bank governorates.

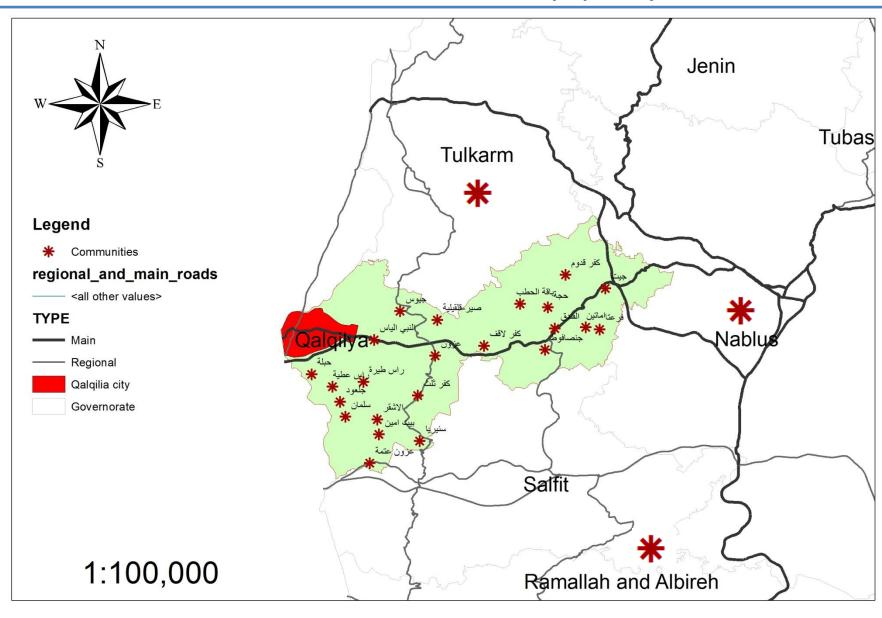




west bank governorates connected by main and regional roads " Qalqilia governorate location "

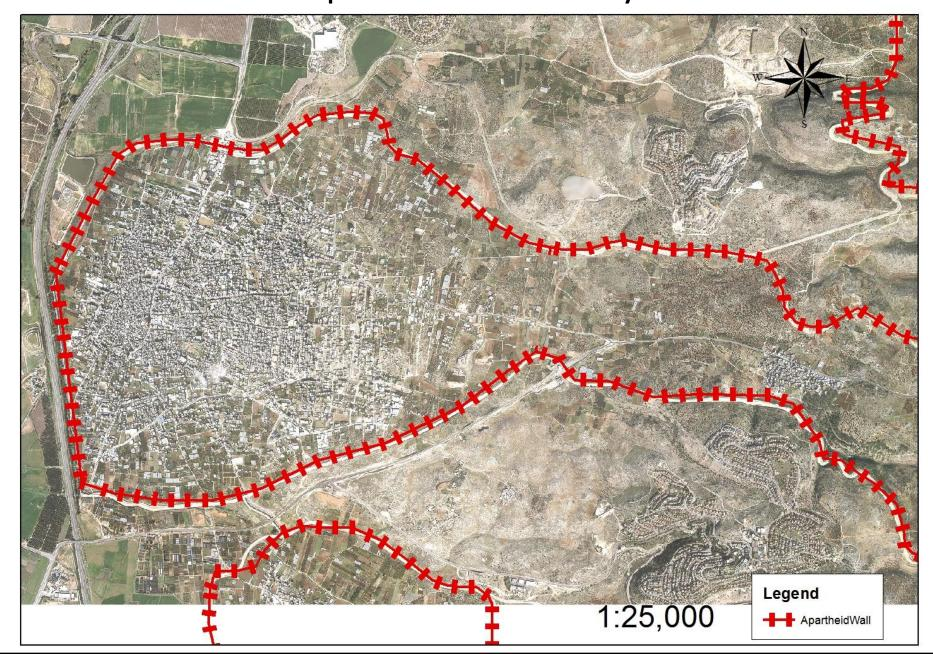
There is a regional road linking Qalqilya with Nablus. This is a positive point for the governorate, where it is easy to reach the governorate and connect with the other governorates

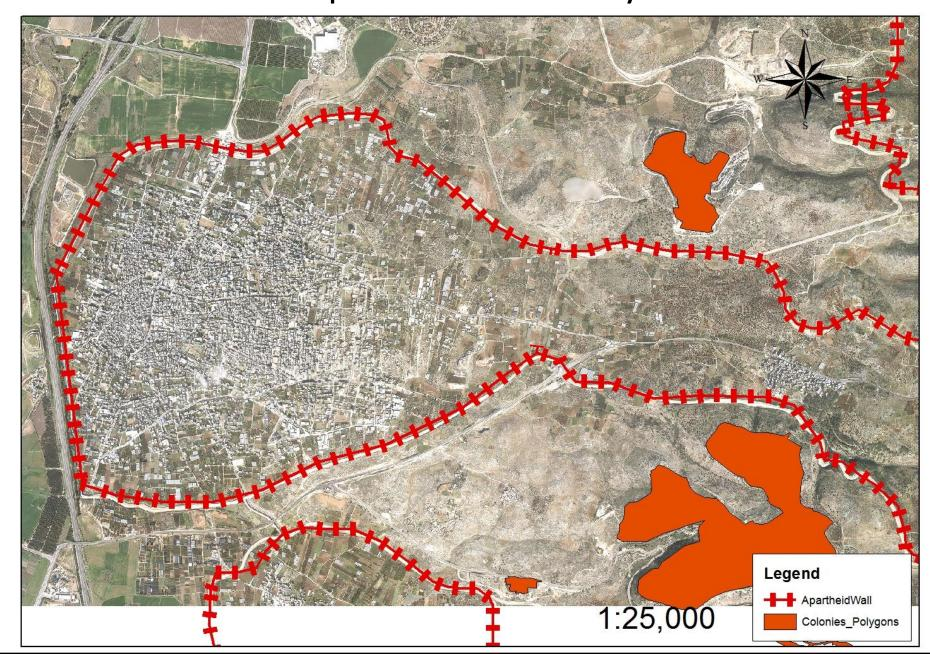
communities that connected to qalqilia city

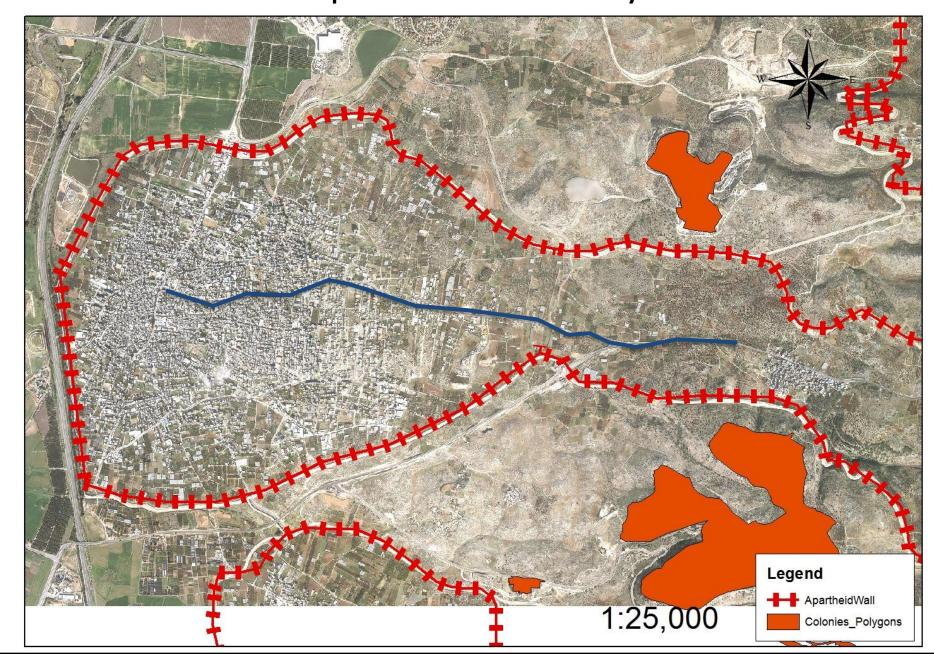


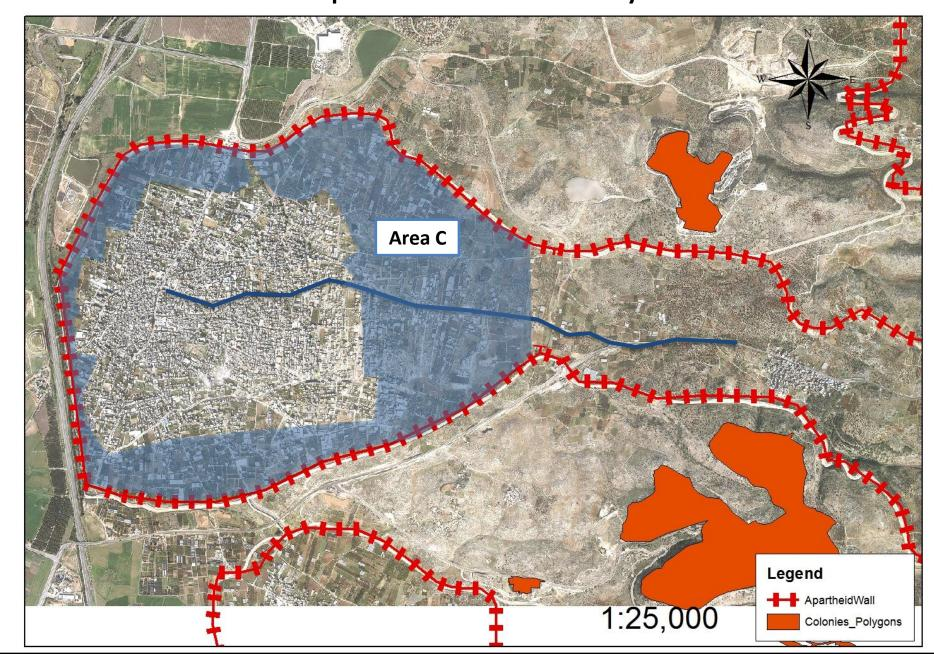


1







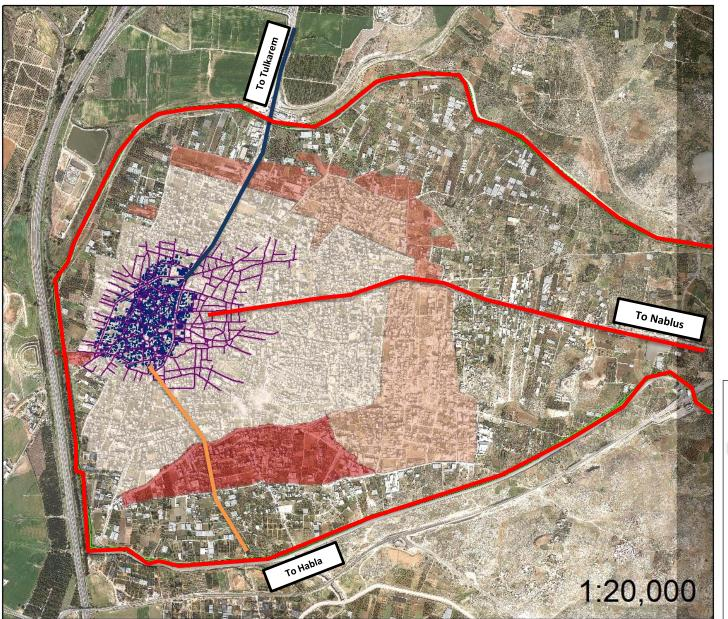


2


Population density and construction is increasing dramatically

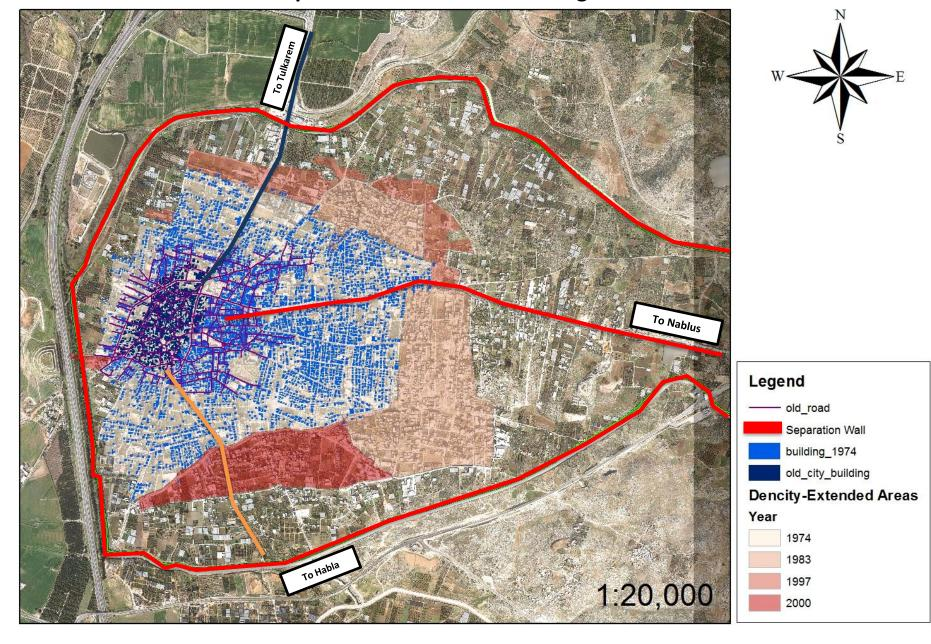
Historical development of streets and buildings

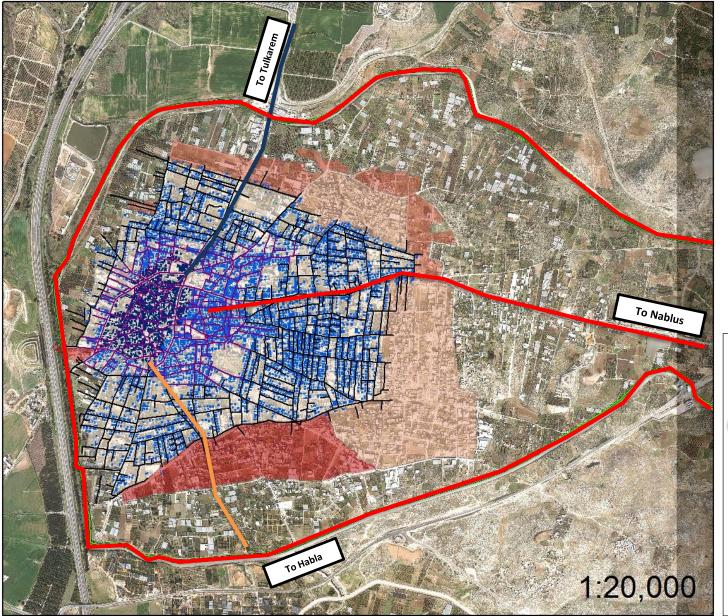
Population studies



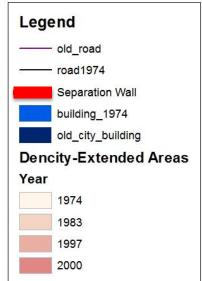


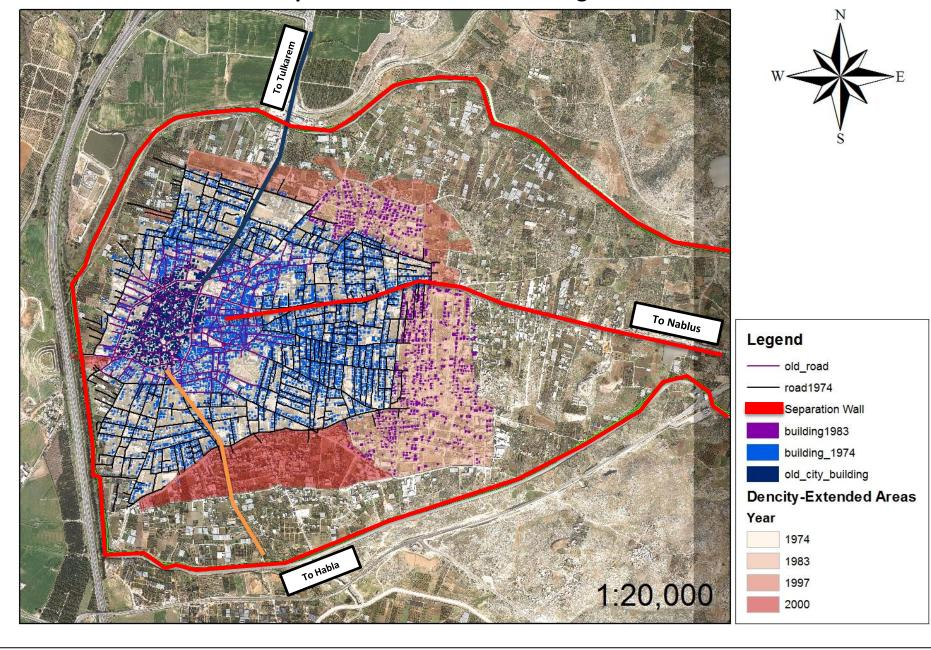


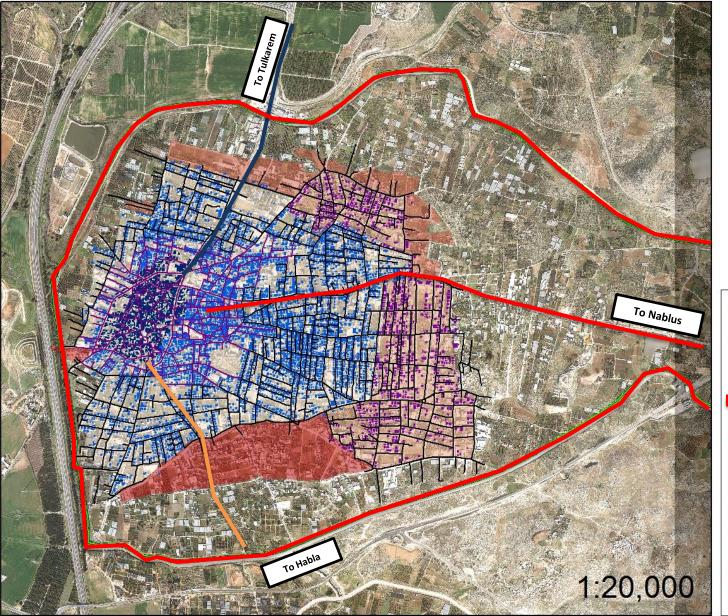




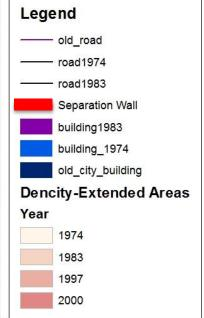


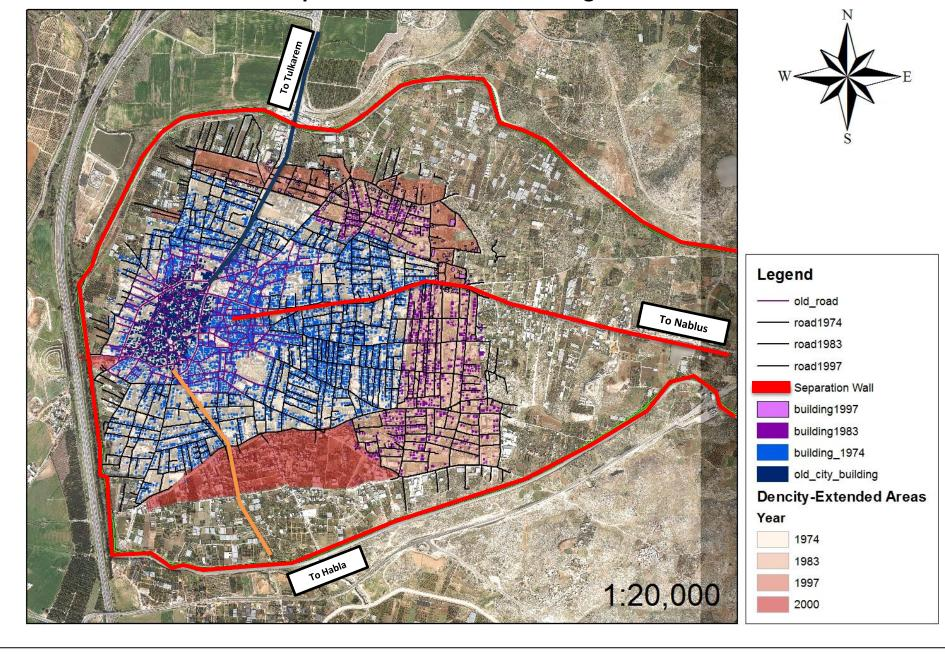


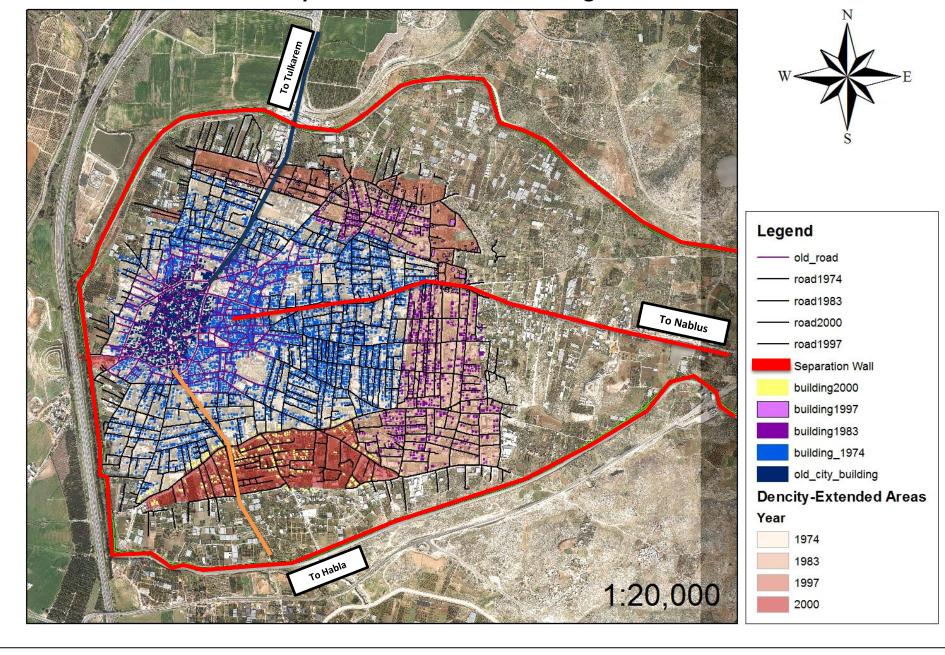






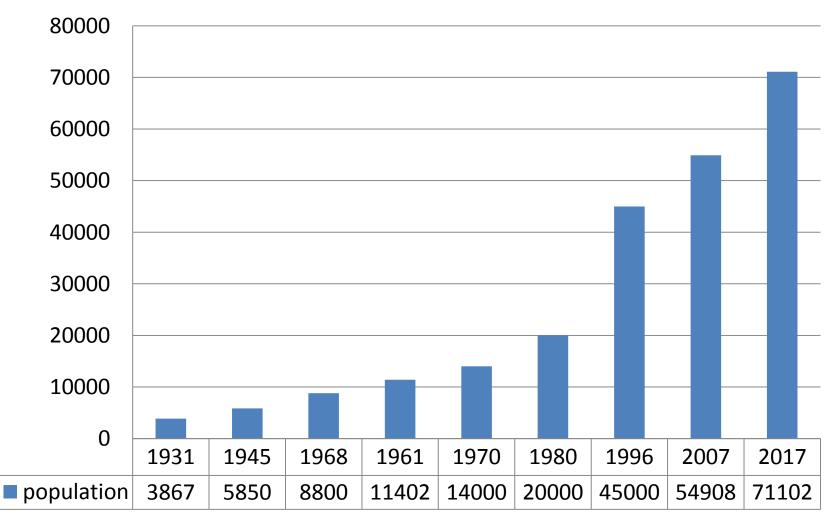




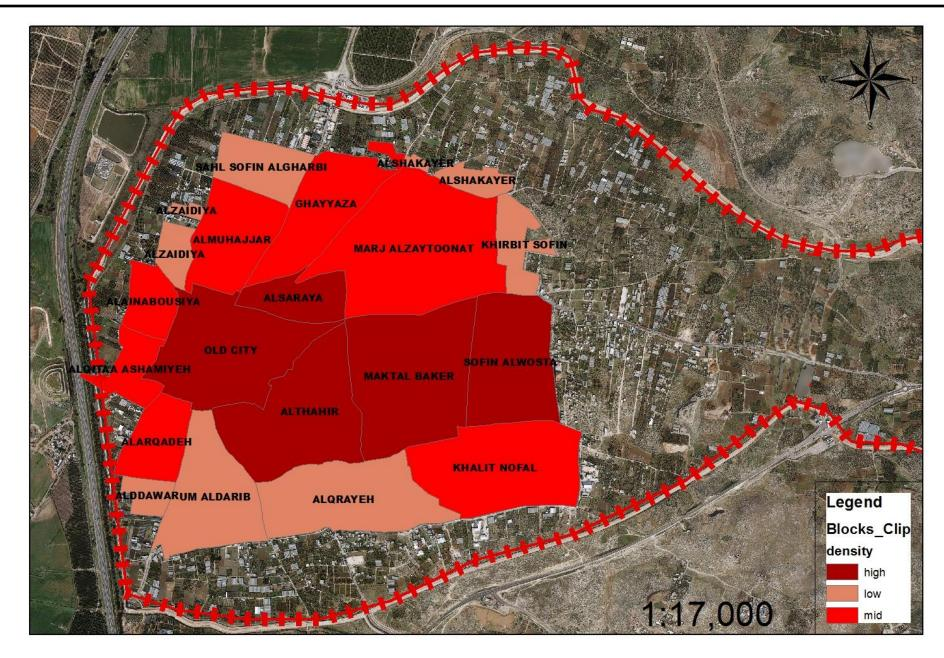


Population studies

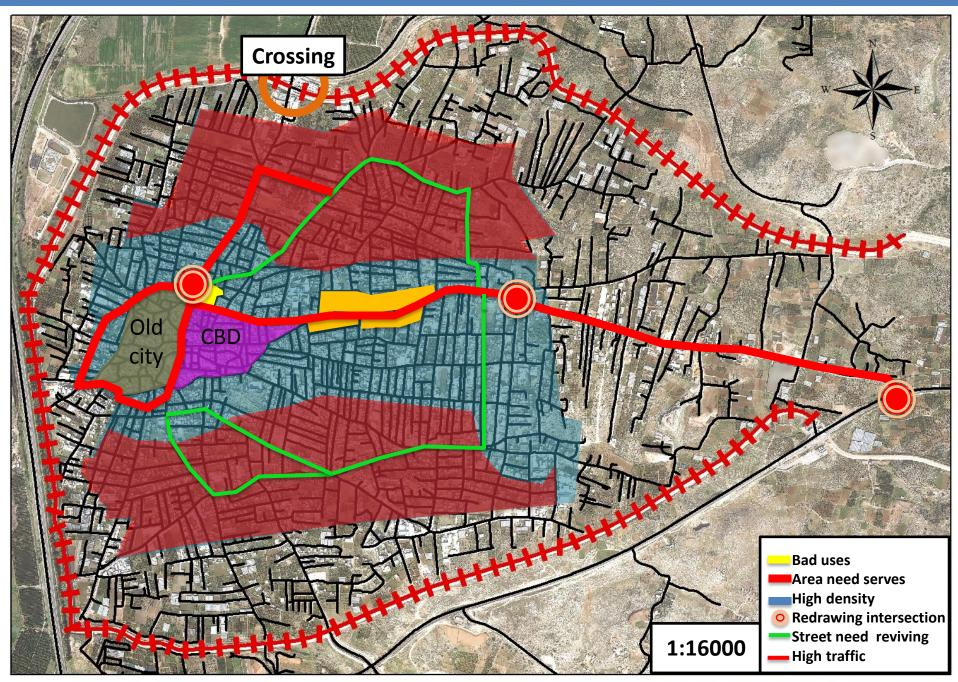




City neighborhoods density



Problems in the city of Qalqiliya

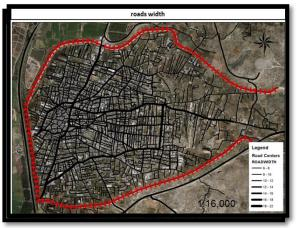


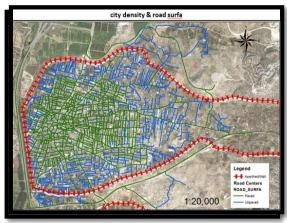
Qalqilia city roads Diagnosis

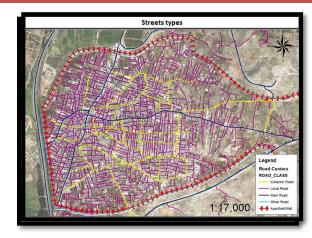
Streets types roads width road Surface roads direction commercial streets Road speed

VPH services roads used by trucks Traffic volume counts transportation movements

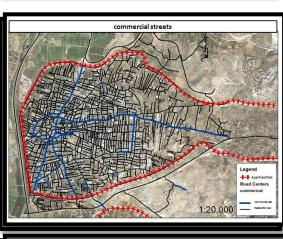
Qalqilia city roads Diagnosis

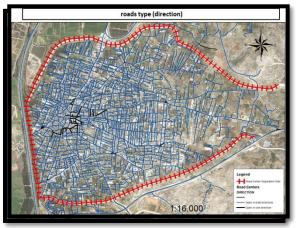


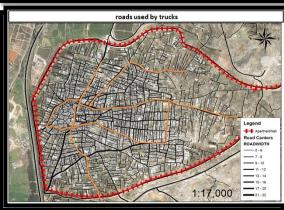


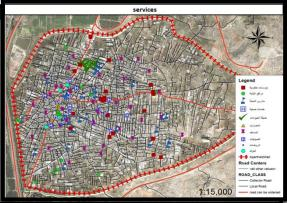


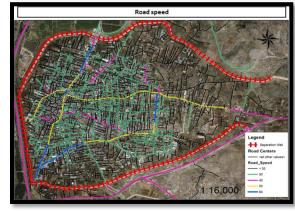




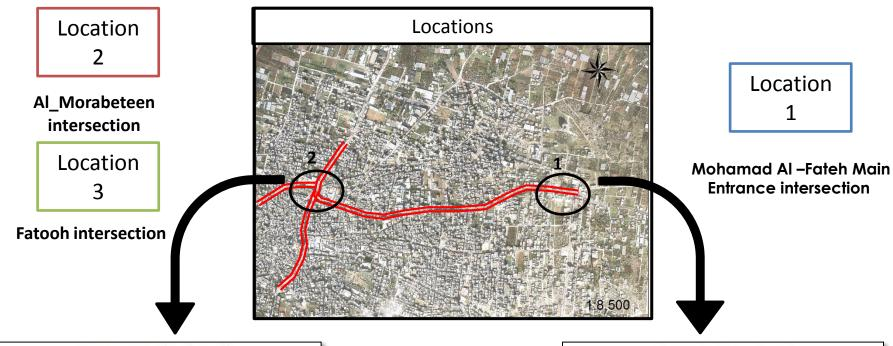




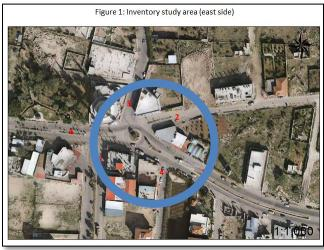




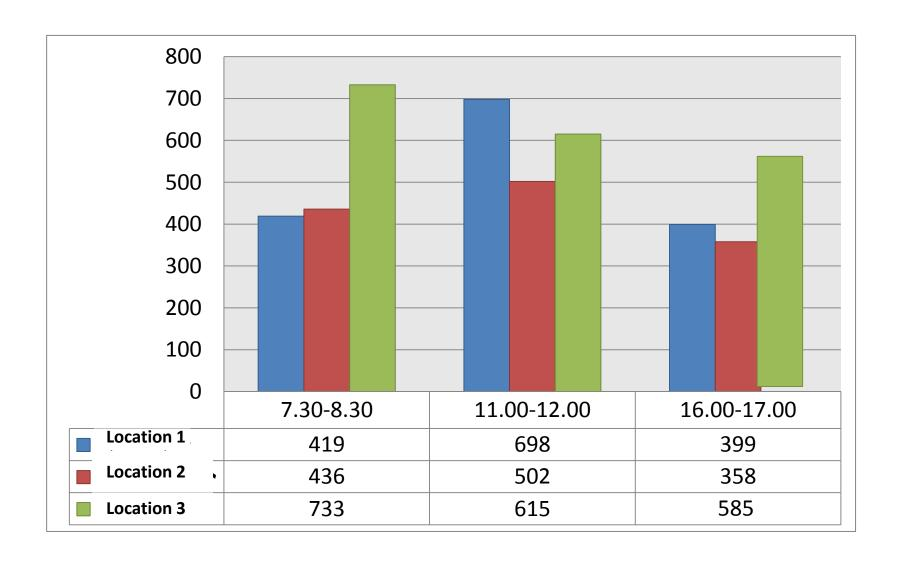
Traffic volume counts







Traffic volume counts



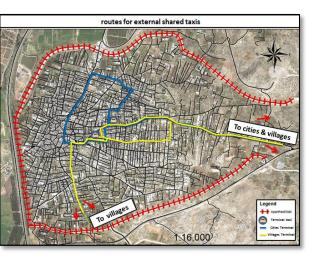
ANALYSIS AND STRATEGIC PLANNING

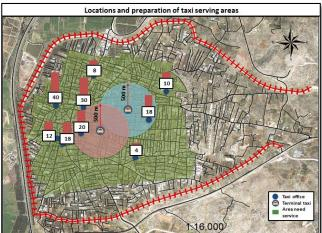
SWOT Analysis

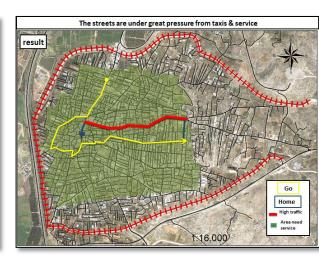
Positive Map

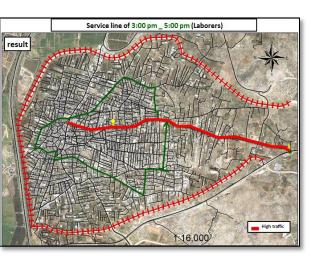
Negative map

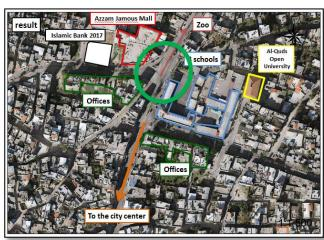
ANALYSIS AND STRATEGIC PLANNING

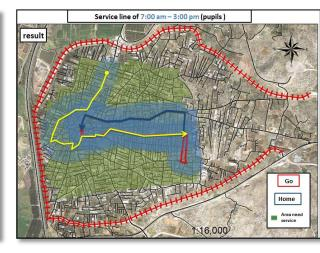




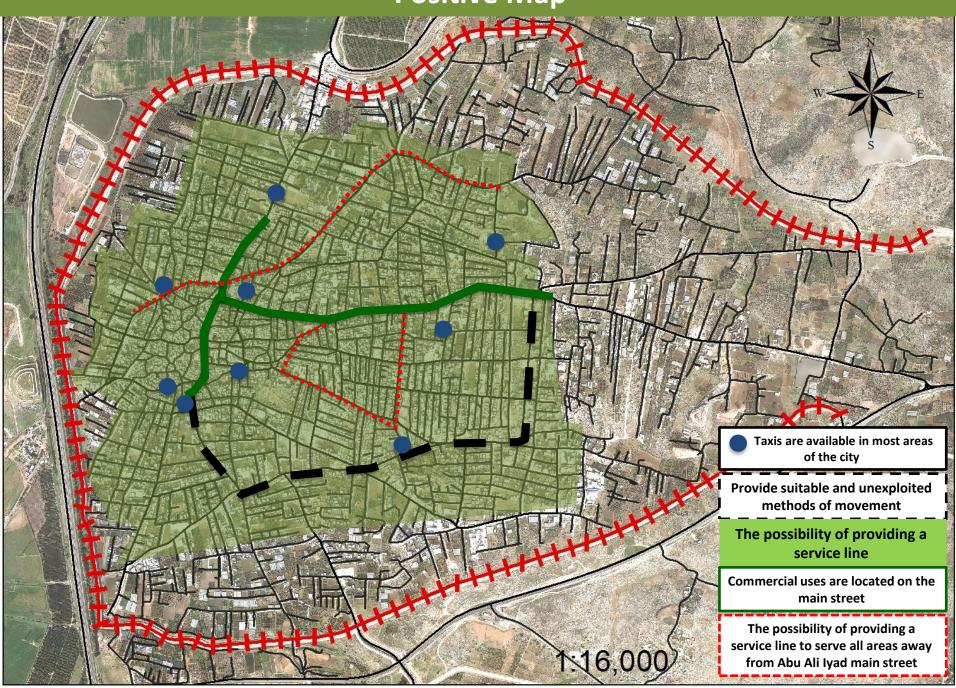


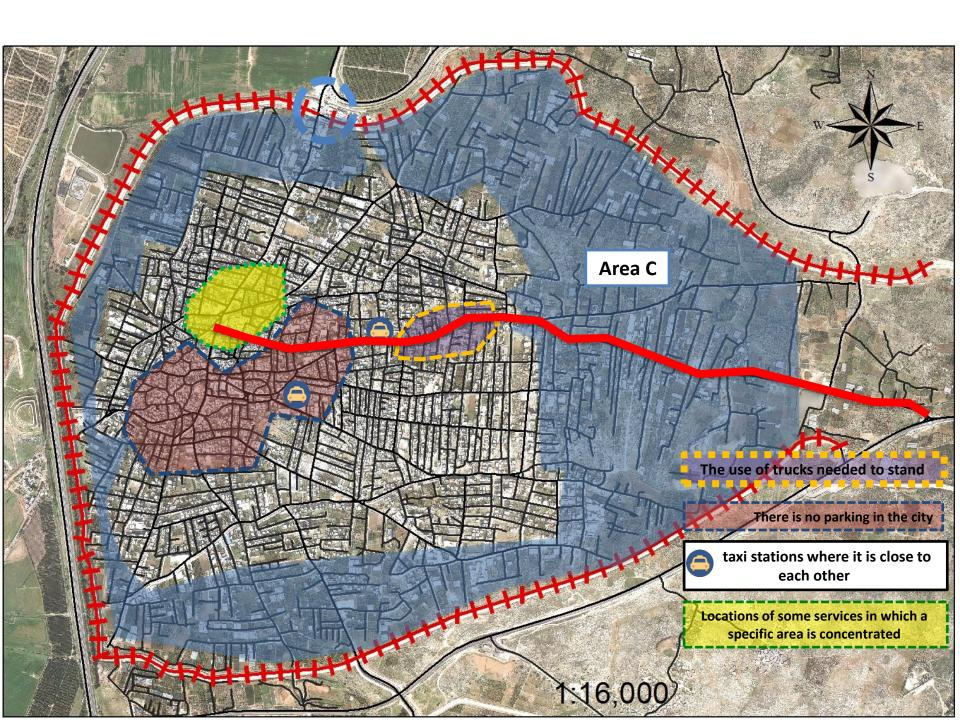






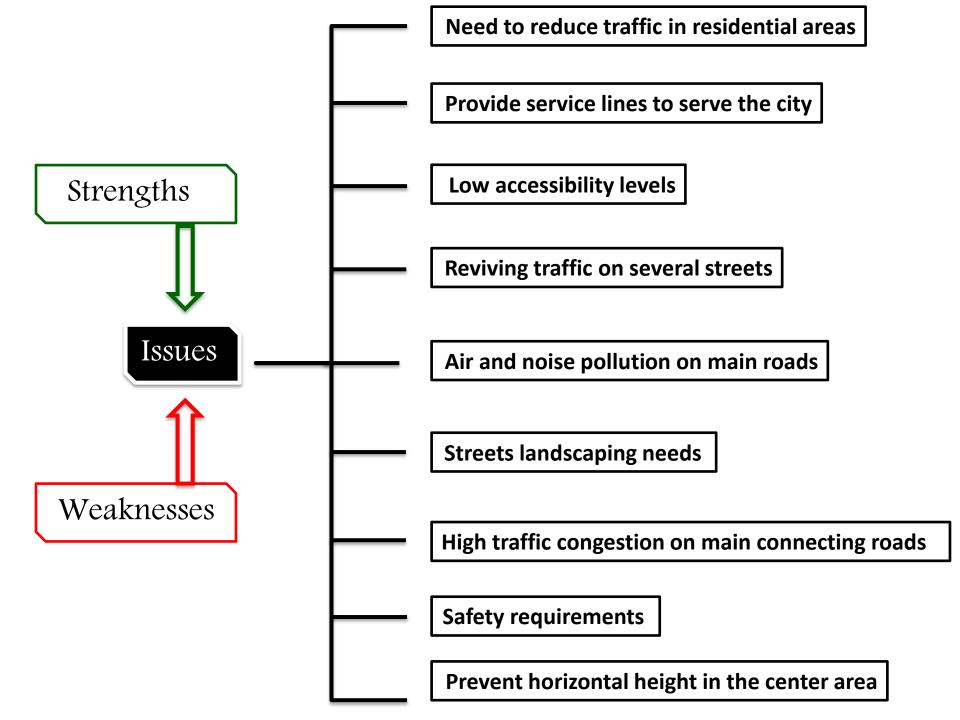
Positive Map

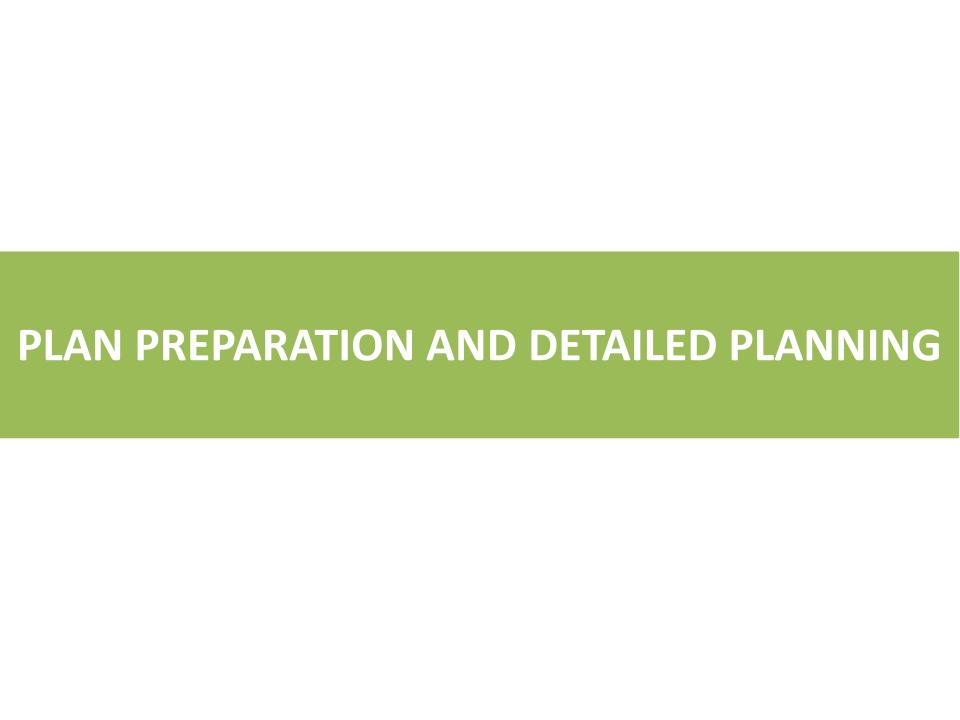


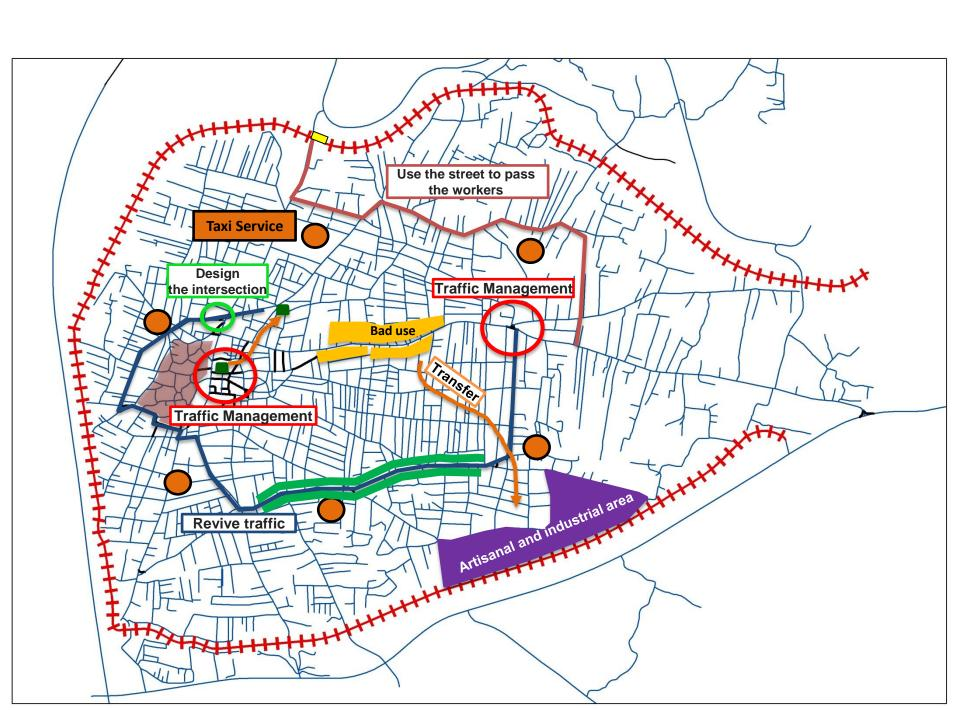


Main Goals

Economic Benefits	Social Benefits	Environmental Benefits
Savings in transportation costs	Improved transportation options and choices	Green space
Increasing the demand for public services	Community cohesion	Reduced air pollution
Transfer more efficient	Increased physical activity and health	Reduced resource consumption
	Congestion reduction	Reduced water pollution
		Reduced "heat Island" effect

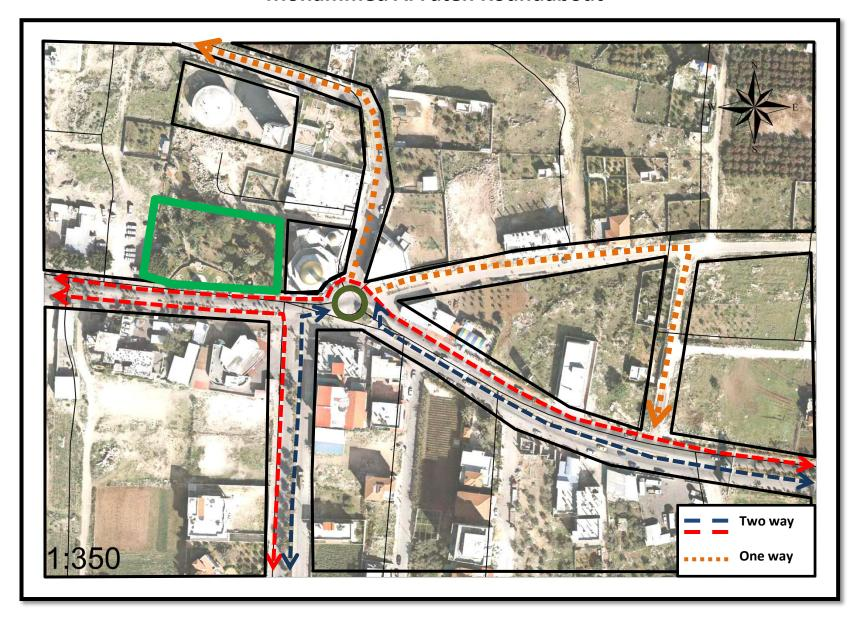




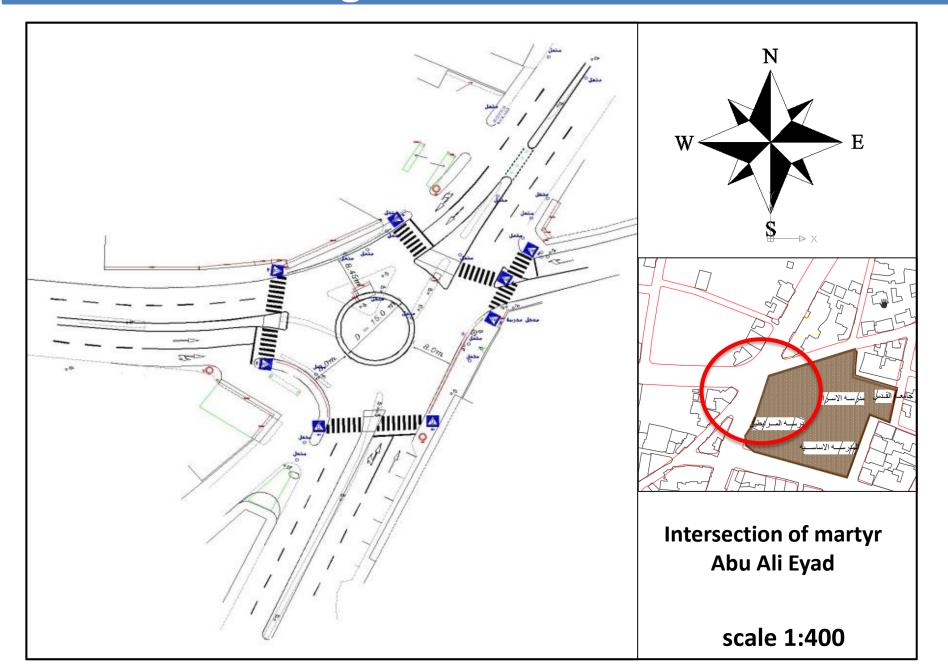


Traffic Management

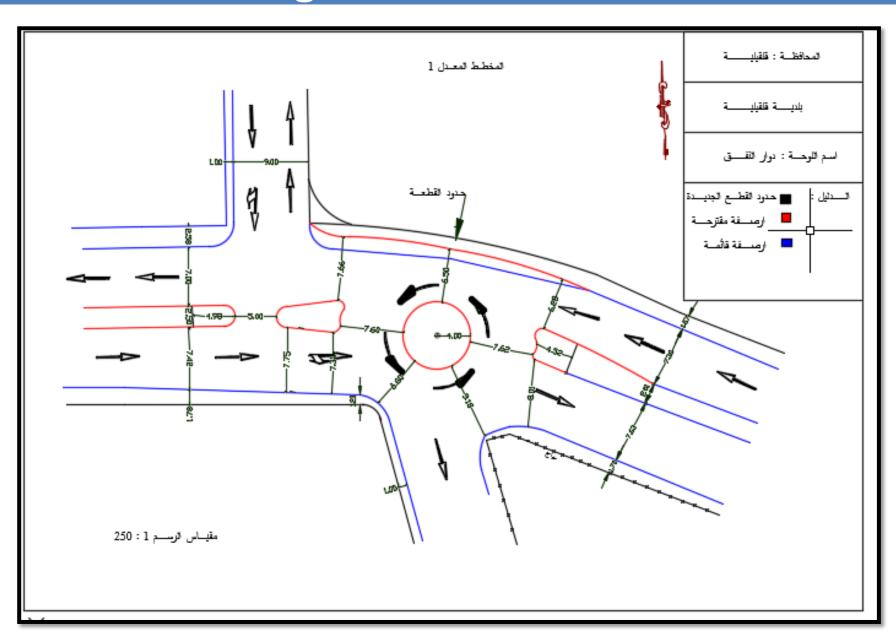
Mohammed Al Fateh Roundabout

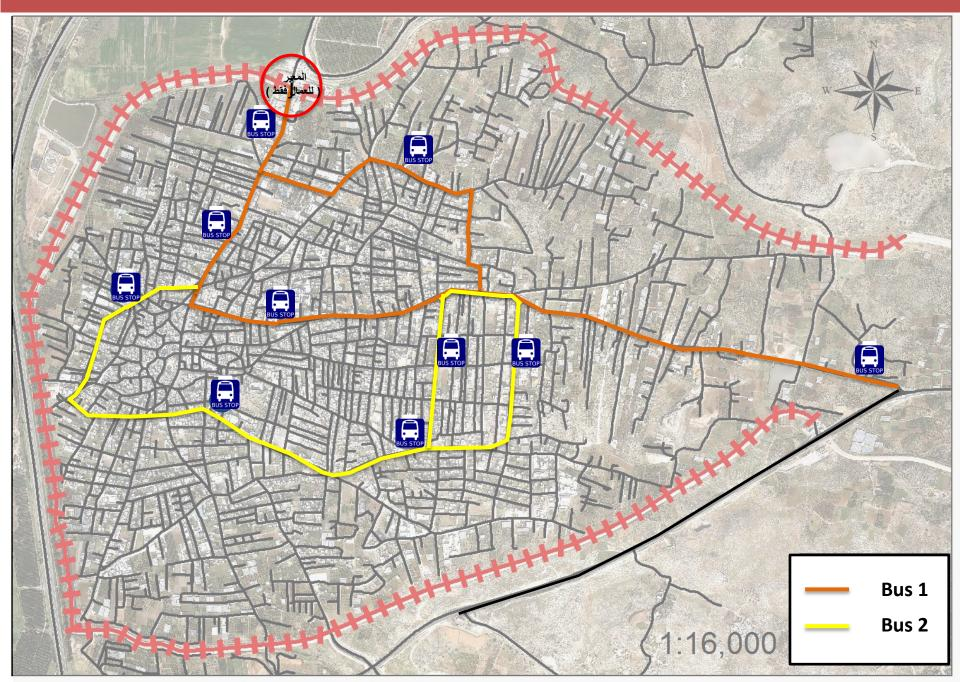


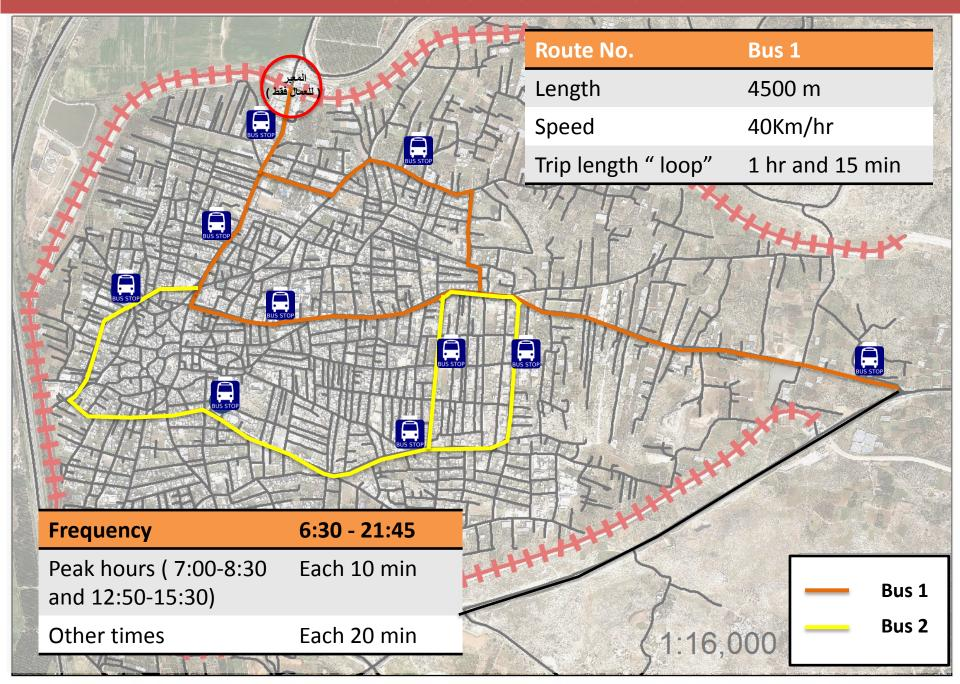
Design the intersection

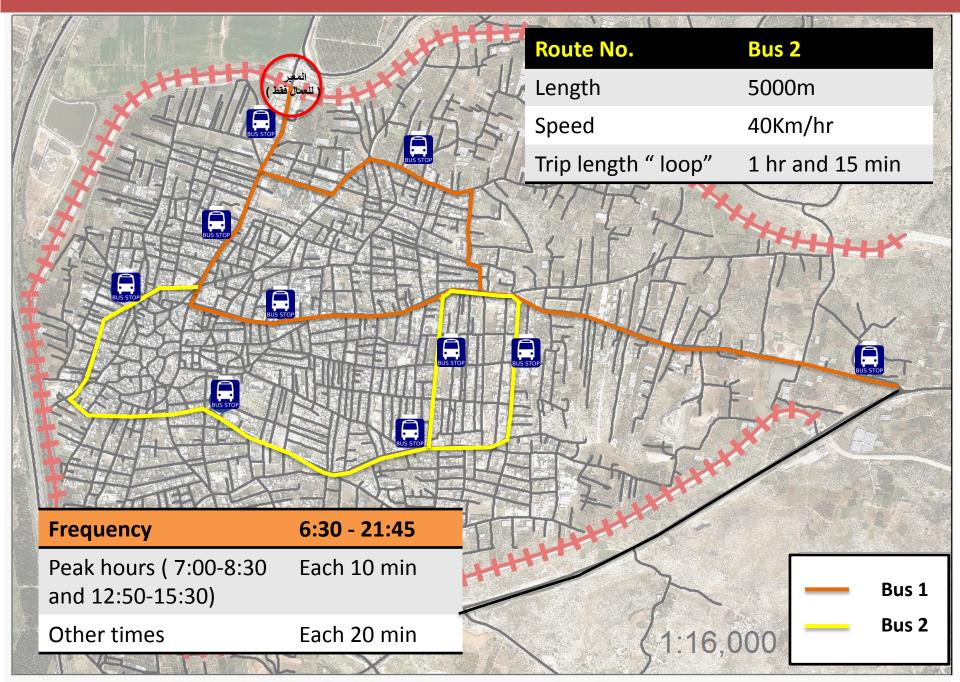


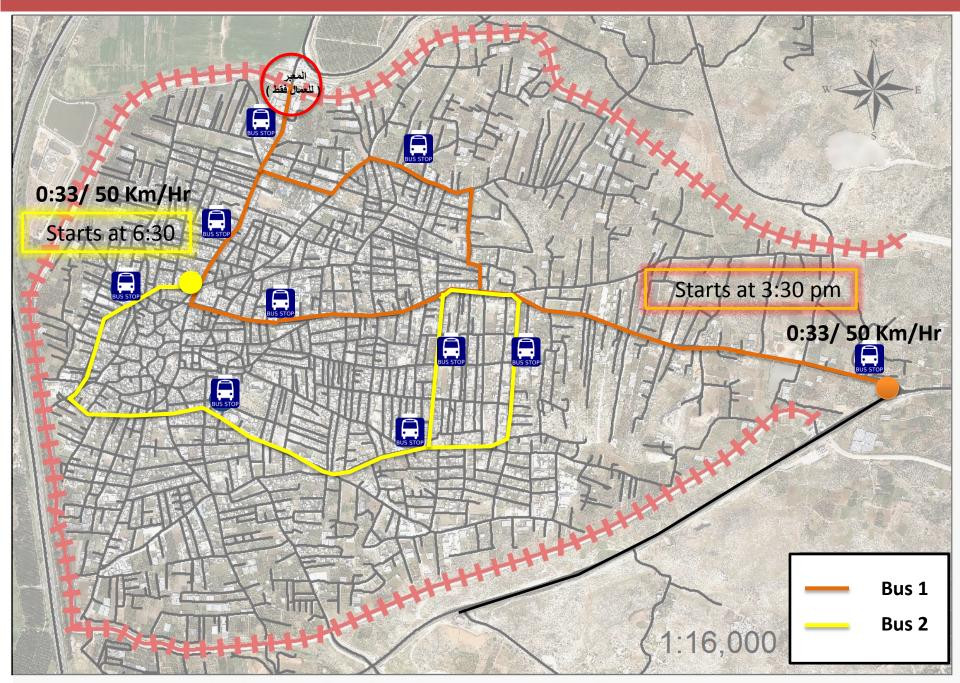
Design the intersection





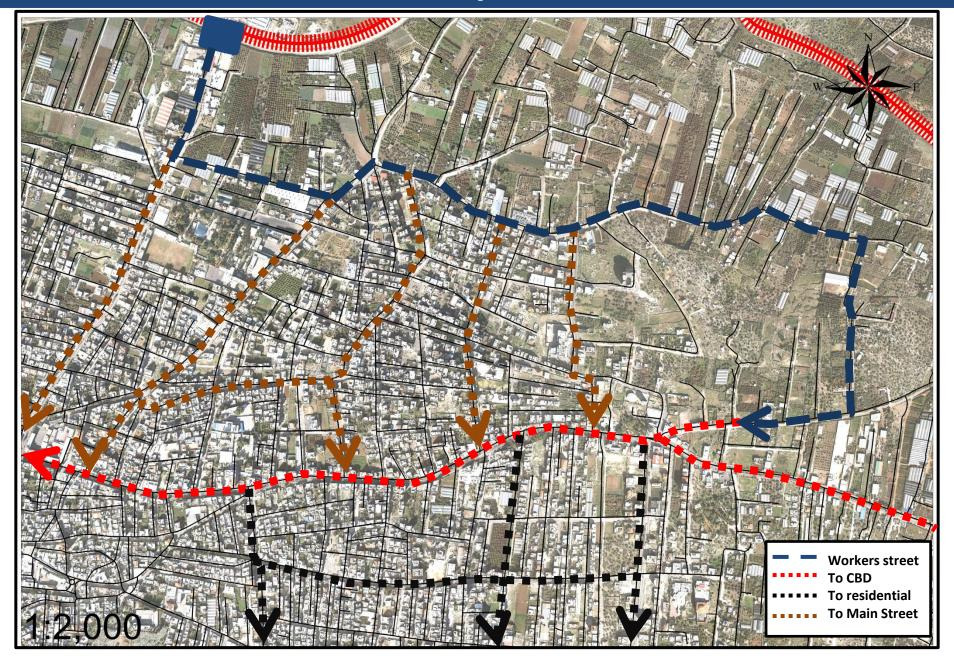




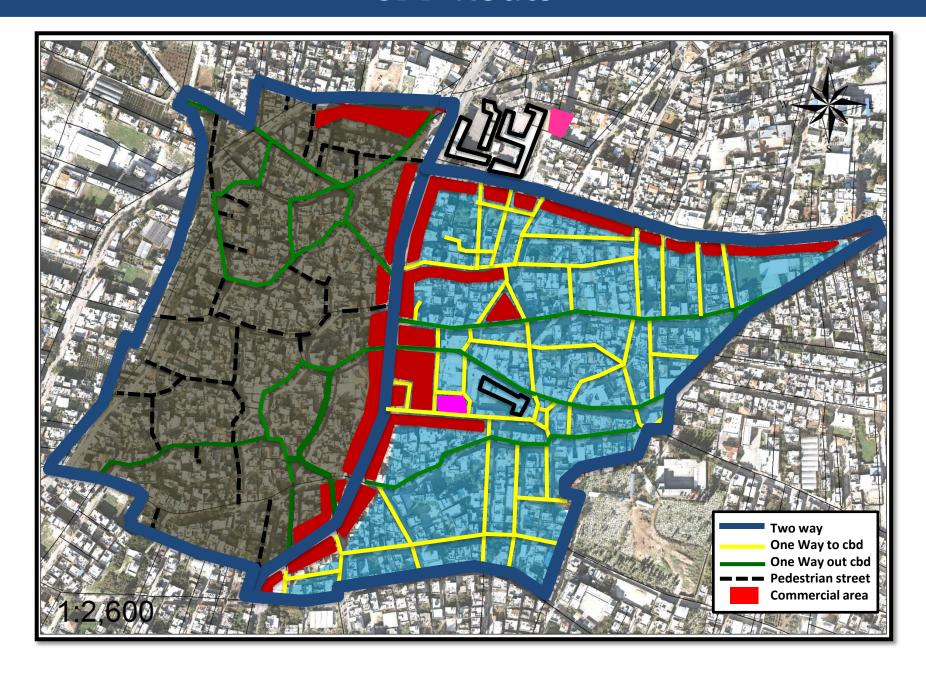


Locations and preparation of taxi serving areas 10 40 30 18 20 12 18 Taxi office Terminal taxi Area need service 入16,000

Use the street to pass the workers

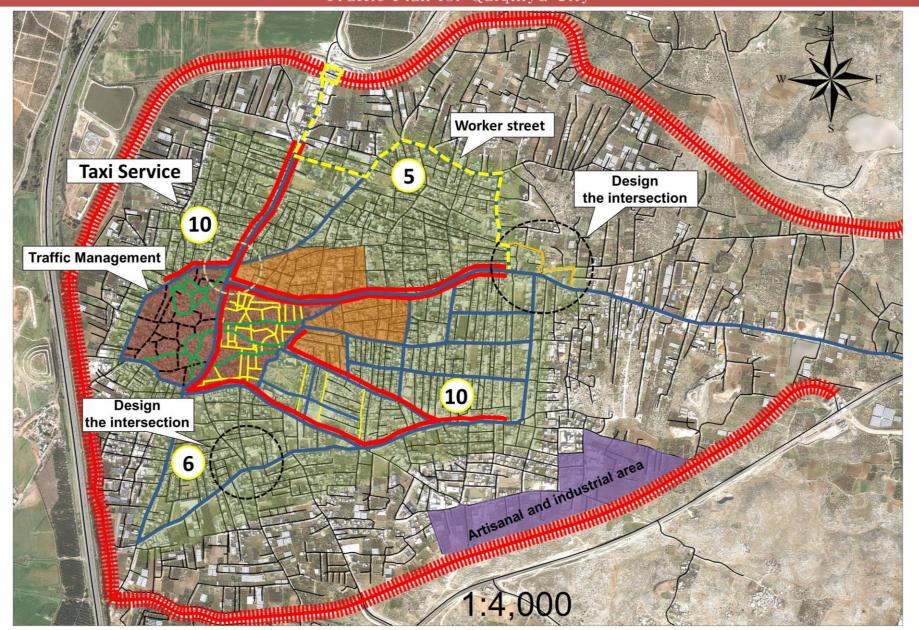


CBD Routs



Conclusion

Traffic Plan for Qalqiliya City



Thank You