An-Najah National University Faculty of Graduate Studies

Rooftop Rainwater Harvesting to Alleviate Domestic Water Shortage in the West Bank, Palestine

By

Sandy Mofleh Ghazi Alawna

Supervisor

Dr. Sameer Shadeed

This Thesis is Submitted in Partial Fulfillment of the Requirements of the Degree of Master of Water and Environmental Engineering, Faculty of Graduate Studies, An-Najah National University, Nablus-Palestine.

2019

Rooftop Rainwater Harvesting to Alleviate Domestic Water Shortage in the West Bank, Palestine

By

Sandy Mofleh Ghazi Alawna

This thesis was defended successfully on 5 / 9 / 2019 and approved by:

Defense committee Members

- Dr. Sameer Shadeed /Supervisor
- Dr. Fathi Anayah / External Examiner
- Dr. Mohammad N. Almasri /Internal Examiner

Signature

Dedication

To my first friend and my teacher...... To my father To my mother whose prayers have always saved me in hard times To my sister who has always placed trust in me when I was about to lose trust in myself To my brothers who have constantly supported me with achieving my

dreams

Acknowledgement

I need to thank Almighty Allah for completing this thesis after a long journey of research and hard work.

I also need to extend the most sincere gratitude and appreciation to Dr. Sameer Shadeed who constantly provided me with all the necessary effort and advice to write my thesis. Special thanks go also to the defense committee members.

My gratitude and reverence also go to my professors in the Water and Environmental Studies Institute.

This Thesis was performed within the framework of the Palestinian Dutch Academic Cooperation Program on Water (PADUCO 2), funded by the Netherlands Representative Office (NRO) in Ramallah, Palestine. The financial support is gratefully acknowledged.

أنا الموقع أدناه مقدم الرسالة التي تحمل العنوان:

Rooftop Rainwater Harvesting to Alleviate Domestic Water Shortage in the West Bank, Palestine

أقر بأن ما اشتملت عليه هذه الرسالة إنما هي نتاج جهدي الخاص، باستثناء ما تمت الإشارة إليه حيثما ورد، وأن هذا الرسالة ككل أو أي جزء منها لم يقدم من قبل لنيل أي درجة علمية أو بحث علمي لدى أي مؤسسة تعليمية أو بحثية أخرى.

Declaration

The work provided in this thesis, unless otherwise referenced, is the researcher's own work, and has not been submitted elsewhere for any degree or qualification.

Student's Name:	اسم الطالب:
Signature:	التوقيع:
Date:	التاريخ:

VI		
Table of Contents		

No	Subject	Pages
	Dedication	III
	Acknowledgement	IV
	Declaration	V
	Table of contents	VI
	List of Tables	VIII
	List of Figures	IX
	List of Abbreviations	X
	Abstract	XI
	Chapter One: Introduction	1
1.1	General Background	1
1.2	Research Goal and Objectives	2
1.3	Research Questions	3
1.4	Research Methodology	3
	Chapter Two: Literature Review	10
2.1	Background	10
2.2	Domestic Water Poverty	12
2.3	Water Poverty Mapping	15
2.4	Domestic Rainwater Harvesting	16
2.5	Domestic Rainwater Harvesting Suitability Mapping	19
2.6	Domestic Water Poverty and Domestic Rainwater Harvesting Suitability Intersection	21
	Chapter Three: Description of the Study Area	23
3.1	Geography and Topography	23
3.2	Population	23 23
3.3	Climate	23 24
3.4	Land Use	24
3.5		20
5.5	Domestic Water Supply-Demand Gap Chapter Four: Results and Discussion	30
4.1	The Estimated Rooftop Rainwater Harvesting Volume	<u> </u>
	Rooftop Rainwater Harvesting to Alleviate Domestic	
4.2	Water Shortage	32
4.2.1	Rooftop Rainwater Harvesting to Alleviate Domestic	32
4.2.2	Water Supply-Demand GapRooftop Rainwater Harvesting to Alleviate DomesticWater Shortage in Water Poor Areas	33
4.2.3	Rooftop Rainwater Harvesting to Alleviate Domestic Water Shortage in the Domestic Rainwater Harvesting Suitability Areas	36

4.2.4	Rooftop Rainwater Harvesting to Alleviate Domestic Water Shortage in High Water Poor yet Highly Suitable Areas	42
	Chapter Five: Conclusions and Recommendations	50
5.1	Conclusions	50
5.2	Recommendations	51
	References	53
	الملخص	Ļ

List of Tables

No	Subject	Pages
Table 1	Summary of Concrete Runoff Coefficient	6
Table 2	Population Distribution in the West Bank Governorates	24
Table 3	Annual Areal Average Rainfall of Different West Bank Governorates	26
Table 4	DWSD Gap in the Different West Bank Governorates	29
Table 5	Potential Volume of RRWH in the Different West Bank Governorates	31
Table 6	Adopting of RRWH to Alleviate Domestic Water Shortage in Highly Domestic WP Areas	35
Table 7	RRWH Volume from the Different DRWHS Classes	37
Table 8	RRWH Volume from High and Very High DRWHS Classes	39
Table 9	RRWH Volume from High WP yet Highly Suitable Areas	44
Table 10	Adopting of RRWH to Alleviate Domestic Water Shortage in the Domestic WP yet Suitable Areas in the West Bank	45
Table 11	Adopting of RRWH to Alleviate Domestic Water Shortage in the Very High WP yet Suitable Areas in the West Bank	48
Table 12	Adopting of RRWH to Alleviate Domestic Water Shortage in the High WP yet Suitable Areas in the West Bank	49

IX List of Figures

No	Subject	Pages
Figure 1	ModelBuilder for the Estimation of RRWH Volume	8
	for the Different West Bank Governorates	Ū
Figure 2	Methodological Framework	
Figure 3	Schematic of RWH Using Roof Catchment	11
Figure 4	DWP Map for the West Bank	16
Figure 5	DRWHS Map for the West Bank	20
Figure 6	DWP–DRWHS Intersection Map for the West Bank	22
Eiguro 7	Long Term Annual Average Rainfall Distribution in	25
Figure 7	the West Bank	20
Figure 8	Land Use Map of the West Bank	27
F ' 0	Percentage of RRWH Volume for each Governorate	32
Figure 9	from the Total West Bank RRWH Volume	34
Figure 10	DWSD Gap and RRWH Volume in the Different	33
Figure 10	West Bank Governorates	00
Figure 11	Percentage of RRWH Volume for Different DRWHS	40
rigule 11	Classes in the West Bank	40
Figure 12	Percentage of RRWH Volume for Different DRWHS	41
Figure 12	Classes in the Different West Bank Governorates	••
Figure 13	Percentage of RRWH Volume for Different DWP-	46
Figure 15	DRWHS Intersection Zones in the West Bank	10
Figure 14	Percentage of RRWH Volume for Different DWP-	45
	DRWHS Intersection Zones in the Different West	47
	Bank Governorates	

List of Abbreviations

ARIJ	Applied Research Institute Jerusalem
DRWHS	Domestic Rainwater Harvesting Suitability
DWP	Domestic Water Poverty
DWPI	Domestic Water Poverty Index
DWSD	Domestic Water Supply-Demand
HEC	Hydro Engineering Consultancy
HP/VHS	High Poverty/Very High Suitability Zone
HP/HS	High Poverty/High Suitability Zone
l/c/d	Liter per Capita per Day
МСМ	Million cubic meters
PCBS	Palestinian Central Bureau of Statistics
PDWS	Potential for Domestic Water Saving
PMD	Palestinian Metrological Department
PWA	Palestinian Water Authority
RRWH	Rooftop Rainwater Harvesting
RWH	Rainwater Harvesting
VHP/HS	Very High Poverty/High suitability Zone
VHP/VHS	Very High Poverty/Very High Suitability Zone
WHO	World Health Organization
WPI	Water Poverty Index
WP	Water Poor Areas
	1

Rooftop Rainwater Harvesting to Alleviate Domestic Water Shortage in the West Bank, Palestine By Sandy Mofleh Ghazi Alawna Supervisor Dr. Sameer Shadeed

Abstract

Water is a key factor for sustainable development. In arid and semiarid regions, water is becoming less in quantity and bad in quality. This is due to the increasing demand of water for different uses. Among which, the domestic use is the most important. This situation compiled the dire need to look for a new and sustainable water resources (e.g. rooftop rainwater harvesting, RRWH). This study aims to assess the domestic water supplydemand (DWSD) gap (deficit) in the different West Bank governorates and to evaluate the possibility of RRWH technique to bridge this gap. Moreover, to evaluate the possibility of adopting RRWH to alleviate the domestic water shortage in water poor (WP) yet highly domestic rainwater harvesting suitability (DRWHS) areas. Additionally, the potential volume for domestic water saving (PDWS) from RRWH in the different West Bank governorates were evaluated. The methodology of this study mainly rely on the geographic information system (GIS) together with MS Excel. RRWH volumes were estimated for the different West Bank governorates based on the available GIS shapefiles of buildings and long-term areal annual average rainfall. According to Palestinian Water Authority (PWA) data for the year 2017, the DWSD gap in the West Bank is nearly 32 million cubic meters (MCM). Generally, there are many strategic options for water resources management to increase water availability and to bridge the DWSD gap. In the West Bank, and given the uncertain water supply from conventional resources (e.g. groundwater), RRWH would be a strategic option to bridge the DWSD gap. The results of this study show that the RRWH volume that can be harvested from the West Bank rooftops is nearly 37 MCM. Additionally, the adoption of RRWH in the West Bank can bridge the DWSD gap in Tubas, Salfit, Ramallah & Al-Bireh and Jerusalem governorates. Moreover, the adoption of RRWH in the high to very high DRWHS areas can harvest nearly 89% of the total RRWH volume in the West Bank. Implementation of RRWH in the high water poor yet suitable areas amounted to 53% of total RRWH volume in the West Bank. This study will help potential stockholders toward adopting of RRWH as a viable water resources option to minimize the domestic water shortage mainly in the water poor areas in the West Bank.

Chapter One Introduction

1.1 General Background

Worldwide, population increase leads to an increase in water demand for different purposes (Liuzzo et al., 2016). People living in water poor (WP) areas around the world suffer from lack of access to drinking water (Sturm et al., 2009). In these areas, Rooftop Rainwater Harvesting (RRWH) techniques (e.g. cisterns) are still practiced as a main source for drinking purposes (Mbua, 2013; O'Brien, 2014).

In different countries, the consumption of domestic water ranges from seven to 300 liter per capita per day (l/c/d) (Thomas, 1998). In arid and semiarid regions (e.g. Palestine) which are characterized by high temporal and spatial rainfall variation and uncertain water supply, Rainwater Harvesting (RWH) becomes a sustainable option to alleviate domestic water shortage in high WP areas.

RWH is a very old practice and several countries all over the world used different RWH techniques among which those used for domestic purposes (Li and Gong, 2002; Fooladman and Sepaskhah, 2004; Villarreal and Dixon, 2005; Sazakli et al., 2007; Mwenge Kahinda et al., 2007; Abdul-Hamid, 2008; Barnes, 2009; Ghisi et al., 2009; Despins et al., 2009; Abdulla and Al-Shareef, 2009; Sturm et al., 2009; Shadeed and Lange, 2010; Imteaz et al., 2012; Vialle et al., 2012; Liaw and Chiang, 2014; Lizárraga-Mendiola et al., 2015; Adugna et al., 2018). Water resources are classified in to conventional (e.g. groundwater, surface water) and non-conventional (e.g. desalinated water, RWH, treated wastewater). Due to political constraints, conventional water resources in Palestine become limited. As, such Palestinians have to look in to non-conventional resources to bridge the increasingly DWSD gap. RRWH is seen to be a sustainable one. The implementation of RRWH has several advantages such as the RRWH system needs low energy to operate the system, the RRWH system requires limited technical knowledge, the system requires local material for construction and the RRWH system is usually socially, economically and environmentally acceptable.

The RRWH techniques (e.g. cisterns) were widely used in Palestine back to 4000 year ago (Critchley et al., 1991; ARIJ, 2012). According to PWA (2011), the RWH from cisterns provided nearly four million cubic meters (MCM) of water for domestic use in the West Bank.

1.2 Research Goal and Objectives

The main goal of this research study is to assess the potential of adopting RRWH to alleviate the domestic water shortage in the West Bank, Palestine. In light of the above, the following objectives are achieved for the different West Bank governorates:

- 1. Assess the existing domestic water supply-demand (DWSD) gap.
- 2. Estimate the potential volume of RRWH.
- 3. Evaluate the possibility of adopting RRWH to bridge the DWSD gap.

- 4. Evaluate the possibility of adopting the RRWH to alleviate the domestic water shortage in high WP yet highly DRWHS areas.
- 5. Estimate the potential for domestic water saving (PDWS) from adopting of RRWH.

1.3 Research Questions

The following are the research questions:

- 1. What is the status-quo of DWSD gap in the different West Bank governorates?
- 2. What is the potential volume of RRWH for the different West Bank governorates?
- 3. Does adopting RRWH bridge the DWSD gap in the different West Bank governorates?
- 4. Does the implementation of RRWH alleviate the domestic water shortage in the high WP yet highly DRWHS areas?
- 5. What is the PDWS from adopting RRWH in the different West Bank governorates?

1.4 Research Methodology

To achieve the objectives of this research, firstly the research problem (DWSD gap) and objectives were identified. In this study, data were collected from different sources which include:

- Water resources data from PWA.
- Population data from Palestinian Central Bureau of Statistics (PCBS).
- Rainfall map from Hydro Engineering Consultancy (HEC) database as GIS raster (IDW).
- Governorates and buildings (rooftops) shapefiles from Ministry of Local Government (GeoMOLG) database as vector data.
- Domestic water poverty (DWP) and domestic rainwater harvesting suitability (DRWHS) maps from Shadeed et al. (2019) as rasters.

The DWSD gap was estimated based on PWA water resources data for the year 2017. The available DWP and DRWHS raster were analyzed for the selection of WP yet DRWHS areas in West Bank. RRWH volume was estimated based on rooftop areas and long term annual average rainfall for each governorate. Depending on the West Bank buildings shapefile and by GIS, the rooftop areas for the West Bank buildings for the different governorates were estimated.

In this study, the potential volume of RRWH in each governorate was estimated using the following equation (Gould and Nissen-Petersen, 1999):

$$V = \sum_{i=1}^{n} R_c \times R_i \times A_i \dots Eq (1)$$

where:

V: Potential volume of RRWH.

n: Number of rooftops.

R_i: Average annual rainfall for each rooftop.

 A_i : Area for the i^{th} rooftop.

R_c: Runoff coefficient.

In this study, R_C of 0.9 was assumed, which in the range of R_C values used in several studied for concrete rooftops (see Table 1).

R _C	References
0.8	Ghisi et al. (2006)
0.9	Lancaster (2006)
0.85	Thomas and Martinson (2007)
0.7-0.9	Abdul-Hamid (2008)
0.8	Abdulla and Al-Shareef (2009)
0.7-0.95	Farreny et al. (2011)
0.85	Al-Houri et al. (2014)
0.95	Hari et al. (2018)

 Table (1): Summary of Concrete Runoff Coefficient

GIS was utilized to estimate volume of RRWH for the different governorates. The following summarizes the main steps that were followed:

- 1- Rainfall map was converted from raster to vector (points).
- 2- Spatial join between buildings and rainfall map to estimate the average annual rainfall for each rooftop.
- 3- Field calculator was used to multiply the average annual rainfall and rooftop areas with runoff coefficient.

The entire process was automated by ModelBuilder in GIS environment so as to calculate RRWH volume for the different governorates (see Figure 1).

The potential for domestic water saving from the adoption of RRWH was calculated using the following equation (Abdulla and Al-Shareef, 2009):

 $PDWS = 100 \times \frac{V}{DWD}...Eq (2)$

where:

PDWS: Potential for domestic water saving (%).

V: Potential volume of RRWH for each governorate.

DWD: Domestic water demand for each governorate of the year 2017.

Finally, conclusions and recommendations were introduced. The overall methodological framework used in this research study is illustrated in Figure (2).

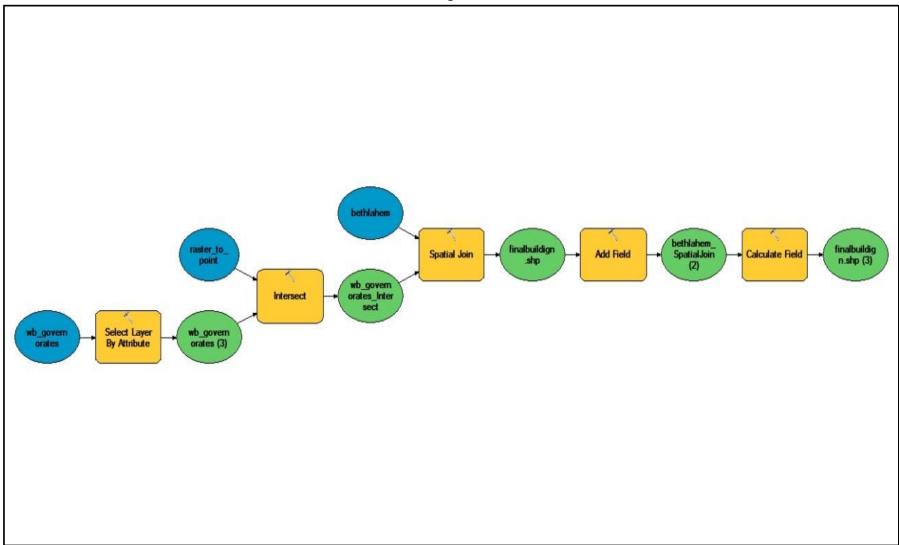


Figure (1): ModelBuilder for the Estimation of RRWH Volume for the Different West Bank Governorates

8

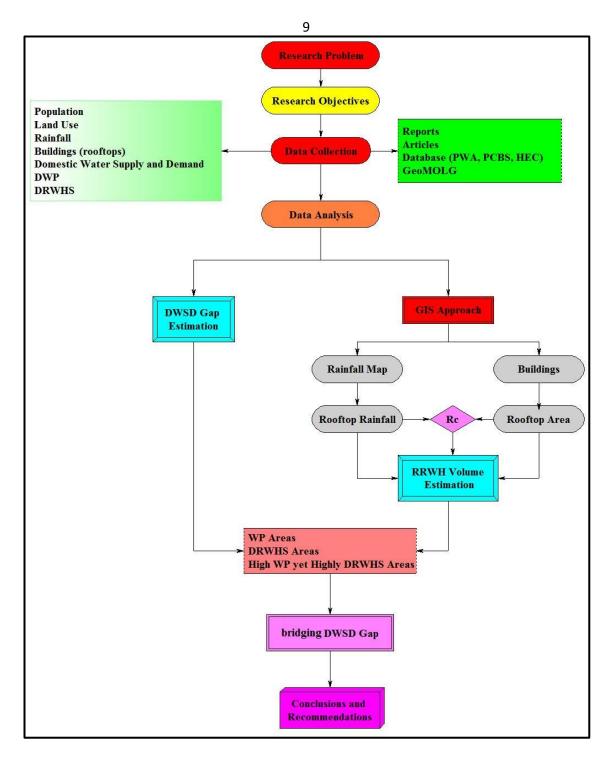


Figure (2): Methodological Framework

Chapter Two Literature Review

2.1 Background

The term RWH is used in different manners and no global definition has been adopted (Ngigi, 2003). RWH is simple and low cost method of collecting and storing rainwater from roofs and surface catchments to be used for different purposes (Mwenge Kahinda et al., 2007; González, 2012).

RWH system consists of three main components:

- Catchment surface: is the surface that receives rainwater and drains off the runoff to the drainage system (Worm and Hattum, 2006). There are many types of catchment system which include (Mbua, 2013; Gould and Nissen-Petersen, 1999):
 - Rooftop catchment system
 - Rock catchment system
 - Ground catchment system
 - Check and earth dams
- Conveyance system: is the system that convert harvested rainwater from catchment surface to storage tank (Mwenge Kahinda et al., 2008). The conveyance system consist of three main components which include gutter, pipes and filter in some cases (Mbua, 2013).

3. Storage system: the harvested rainwater is usually stored in above ground or underground tanks (Mwenge Kahinda et al., 2007) which are made from steal, plastic and concrete (Mbua, 2013). In Palestine concrete is the most common material used for construction of storage tanks. Based on their shape, the storage tanks (cisterns) were divided into two main types; pear shaped and rectangular/square shaped. The shape of cistern is being selected based on existing conditions of soil type (stability), size and cost of excavation and construction.

This research study focuses on rooftop catchment system. As such, buildings (e.g. houses, schools, mosques, hospitals etc.) over the entire West Bank were considered as rooftop catchments which were used to estimate the RRWH volume in different governorates. Figure (3) illustrates the schematic of RWH using roof catchment.

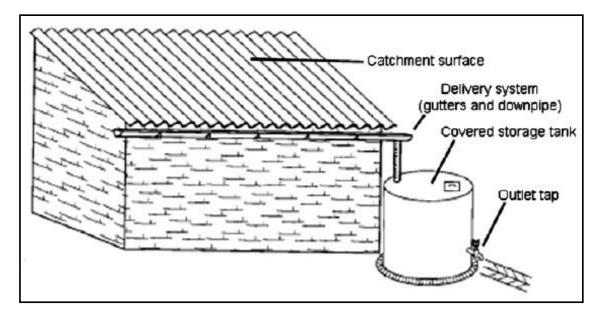


Figure (3): Schematic of RWH Using Roof Catchment (source: Gould and Nissen-

Petersen, 1999)

2.2 Domestic Water Poverty

All over the world, domestic water demand is being increased due to rapid population growth, urbanization and climatic conditions (Cowden, 2008; Villarreal and Dixon, 2005). Many indices have been developed to assess water scarcity. These indices depend on human water needs and water availability (Brown and Matlock, 2011).

Poverty defines as "lack of access to different livelihood capitals" (e.g. water) (Sen, 1999). Water consumption and poverty are highly related. In fact, it is difficult to reduce extreme poverty without enough access to water (Sullivan et al., 2006). Moreover, water and poverty are related to each other through different aspects which include water for hygiene and health, water for production (Rijsberman, 2003). Thus, the linkage between water and poverty can not be described as a single value (Sullivan, 2001).

Water poverty is defined as inadequate available water resources for domestic purposes and food production to stabilize domestic and production requirement. It occurs when water demand is greater than available water supply in specific area (Salameh, 2000). Water poverty is the condition where country cannot afford the cost of water with good quality for all population at any time. Water poverty can be attributed to water scarcity. Water scarcity described by continues water supply-demand gap (Molle and Mollinga, 2003). Water poverty index (WPI) is an interdisciplinary tool combining physical, social, economic and environment information. WPI related with water scarcity and people ability to access water and to use water for different purposes (Sullivan and Meigh, 2003). WPI is a single numerical value ranging from 0 to 100. High number indicate high poverty while low ones indicate low poverty (Molle and Mollinga, 2003; Jemmali and Matoussi, 2012).

The main purpose of developing WPI is to identify areas of high water needs (Sullivan et al., 2006) and as such to reduce water poverty in these areas (Sullivan and Meigh, 2003).

The use of WPI has several advantages (Sullivan et al., 2006; van der Vyver and Jordaan, 2011):

- It is easy to understand by policy makers as it has numerical values.
- It helps understanding the relationship between physical availability of water; its ease of abstraction and the level of welfare.
- It is a mechanism to prioritize water needs based on actual water deficit.
- It helps improve the situation for population suffering from water poverty conditions.

WPI is being developed based on five different components. These are:

- Resources: This component focuses on the physical availability of water resources in the study area considering both quality and quantity (Sullivan et al., 2006; Jemmali and Matoussi, 2012).
- 2- Access: This component means adequate access of water to different users (van der Vyver and Jordaan, 2011).
- 3- Capacity: This component focuses on effectiveness of service providers to supply and manage water resources (Sullivan and Meigh, 2003).
- 4- Use: This component focuses on the use of water for different purposes (domestic and agriculture) (Sullivan and Meigh, 2003). The use of water for domestic purposes gets the highest priority (Manandhar et al., 2012).
- 5- Environment: This component means capture the environmental impact of water management to ensure sustainable environment (Sullivan et al., 2006).

Several studies were conducted to estimate the domestic water poverty index (DWPI). Cullis and Görgens (2015) used six criteria to estimate DWPI in South Africa. Isaac et al. (2008) used 12 criteria to estimate DWPI in the West Bank, Palestine. Shadeed et al. (2019) estimated the DWPI in the West Bank based on several physical criteria.

2.3 Water Poverty Mapping

Water poverty map is a collection of WPI components. Each component represents as a different layer in water poverty map (Cullis and O'Regan, 2004). Water poverty map is developed and used for different purposes, among which:

- To select the high water poverty areas (van der Vyver and Jordaan, 2011).
- To estimate the present and future situations of water poverty in certain study areas (Cullis and Görgens, 2015).
- To provide summary information for socio-economic conditions corresponding to water poverty in any country (Cullis and O'Regan, 2004).

In the West Bank, Shadeed et al. (2019) developed a DWP map. The map was classified into five water poverty classes (based on natural breaks approach in GIS). In this study, the map was used to select the high to very high DWP areas in the West Bank.

The developed DWP map (see Figure 4) shows that 57% and 23% of the West Bank areas are classified as high to very high and moderate DWP areas, respectively. Whereas, low to very low DWP areas accounts for 19% of the West Bank area.

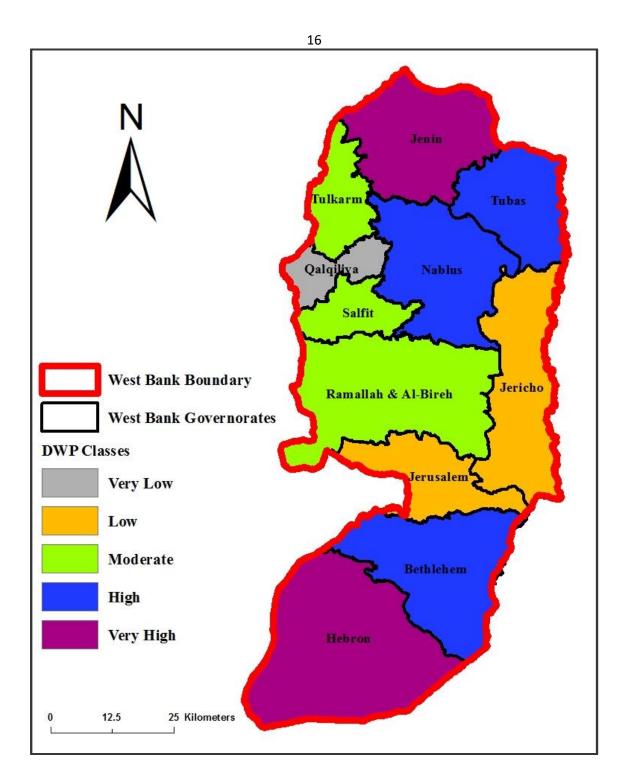


Figure (4): DWP Map for the West Bank (source: Shadeed et al., 2019)

2.4 Domestic Rainwater Harvesting

All over the world, the consumption of water for domestic purposes represents 10% of total water demand. According to PWA (2017), 64% of

water supply in the West Bank was used for domestic purposes. Satisfying the domestic water demand is a serious challenge mainly in the water poor areas (Bocanegra-Martínez et al., 2014). Hence, the use of RRWH system to provide water for domestic purposes is essential to alleviate domestic water shortage.

RRWH is a very old technique which is still practiced (Cowden, 2008). In arid and semi arid regions, RWH had been used to provide water for domestic purposes (Mbua, 2013). RRWH is the most commonly used RWH system for domestic purposes (O'Brien, 2014).

The volume of harvested rainwater is affected by total rooftop area and type, annual rainfall amount and economic factors (Liaw and Chiang, 2014; O'Brien, 2014).

Several studies have focused on the estimation of potential amount of RRWH. Ghisi et al. (2006) estimated the saving amounts of drinking water from adoption of RRWH for the residential area of 62 cities in the southern Brazil. Their results indicated that the average potential saving from RRWH for drinking purposes is 69% from water demand.

Abdulla and Al-Shareef (2009) used annual rainfall and total rooftop areas to estimate the potential volume of harvested water. Results show that the total annual volume of RRWH from rooftops in 12 Jordanian governorates equals 15.5 MCM. Aladenola and Adeboye (2010) estimated the potential volume of RRWH in Abeokuta, Nigeria. Results show that the annual volume of RRWH from Abeokuta rooftops is 74 m³/household with an average value of 6.16 m³/household/month.

Mourad and Berndtsson (2011) estimated the RRWH from Syria rooftops. Total rooftop areas for each governorate and annual rainfall in urban areas were used for calculating RRWH volume. From their results, the RRWH amount that can be harvested from urban areas in Syria is nearly 35 MCM.

Pawar-Patil and Mali (2013) estimated the RRWH volume from Pirwadi village of Kolhapur district, Maharashtra (India). From the results of this study the potential volume of RRWH that could be harvested is 11457 m^3 .

Al-Houri et al. (2014) estimated the volume of water harvesting from rooftops of two Jordanian districts. They concluded that the annual amount of RRWH from Al-Jubiha and Shafa-Badran is 1.17 and 0.53 MCM, respectively.

Traboulsi and Traboulsi (2015) used annual rainfall and total number of rooftops to estimate the potential volume of RRWH in Lebanon. According to their results, the potential volume of RRWH from Lebanon rooftops is about 23 MCM. Hari et al. (2018) estimated the RRWH potential in Almasguda, India. Results show that the total RRWH volume is 0.44 MCM.

Adugna et al. (2018) estimated the RRWH from large public institutions in Addis Ababa, Ethiopia. In this study, rooftop areas of large public institutions and average monthly rainfall were used to estimate the RRWH volume. According to their results, the RRWH from large public institutions could supply 2.3% of drinking water in Addis Ababa.

2.5 Domestic Rainwater Harvesting Suitability Mapping

For planning and implementation purposes, it is very important to be able to select the suitable areas for RWH (Mwenge Kahinda et al., 2008). However, the success of any RWH project depends on the proper selection of suitable areas and suitable techniques (Al-Adamat et al., 2012). In semiarid areas, identification of RWH suitable areas is very essential to increase water availability and land productivity (Mbilinyi et al., 2007). Different methods have been developed to identify the suitable sites for RWH (Ghani et al., 2013). The site selection of RWH depends on different criteria (Mahmoud and Alazba, 2014).

In arid and semi-arid areas several GIS-based studies were conducted to select the suitable sites for RWH based on rainfall, soil, topography, runoff and land use (Prinz and Singh, 2000; Mati et al., 2006; Al-Adamat, 2008; Mwenge Kahinda et al., 2008; Al-Adamat et al., 2010; Adham et al., 2016; Dabiri et al., 2016). In the West Bank, Shadeed et al. (2019) developed a DRWHS map (see Figure 5). The map was classified into five DRWHS classes (based on natural breaks approach in GIS). In this study, the map was used to select the suitable areas for domestic rainwater harvesting in the West Bank. Their results indicate that 60% of the West Bank areas are classified as high to very high DRWHS.

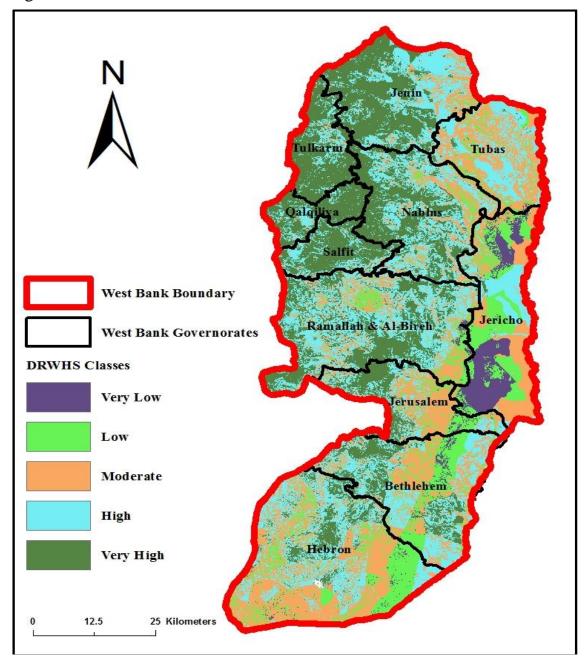


Figure (5): DRWHS Map for the West Bank (source: Shadeed et al., 2019)

2.6 Domestic Water Poverty and Domestic Rainwater Harvesting Suitability Intersection

In this study the available DWP-DRWHS intersection map (Shadeed et al., 2019) is used to select high water poor yet suitable areas in the West Bank (see Figure 6). According to their study, the West Bank areas were classified in to four classes:

- Very high DWP-very high DRWHS areas (VHP/VHS)
- Very high DWP-high DRWHS areas (VHP/HS)
- High DWP-very high DRWHS areas (HP/VHS)
- High DWP- high DRWHS areas (HP/HS)

The study concluded that 31% of the West Bank areas are classified as high to very high DWP yet high to very high DRWHS.

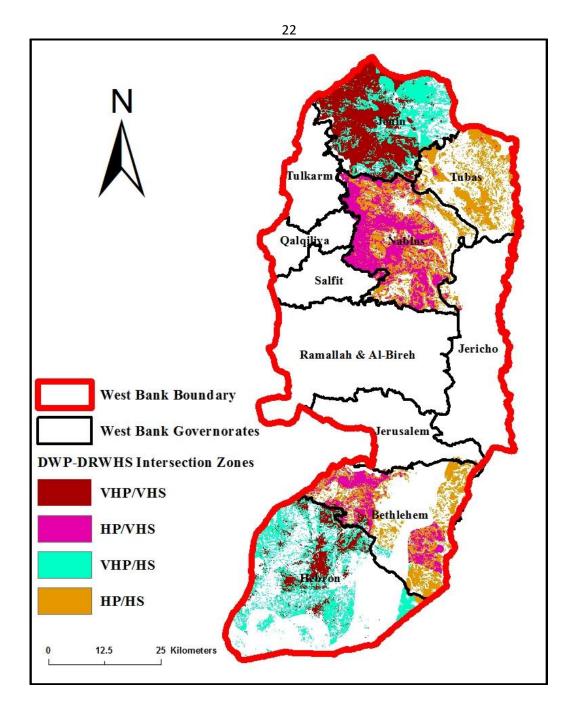


Figure (6): DWP–DRWHS Intersection Map for the West Bank (source: Shadeed et al., 2019)

Chapter Three Description of the Study Area

3.1 Geography and Topography

The West Bank, Palestine is located in the Middle East, west of the Jordan River. The West Bank has a total area of 5658 km². Administratively, the West Bank is divided into 11 governorates. These are: Jenin, Tubas, Tulkarm, Nablus, Qalqiliya, Salfit, Ramallah & Al-Bireh, Jericho, Jerusalem, Bethlehem and Hebron as shown in Figure (4). The surface elevation of the West Bank ranges from 375 meters below sea level in the vicinity of the Dead Sea in Jericho to 1000 meters above sea level in the mountains of Hebron (GeoMOLG, 2018).

3.2 Population

The total population of the West Bank is about 2.88 millions (PCBS, 2017). Hebron governorate has the highest population number and Jericho governorate has the lowest one. Moreover, Jerusalem governorate has the highest population density and Jericho has the lowest one as presented in Table (2).

0/ of 7			
ation West I	Bank Density	Population Density (capita/km ²)	
382 11	573		
072 2	146		
803 6	684		
680 13	620		
670 4	709		
579 3	367		
679 11	391		
567 15	1219		
096 25	687		
278 8	354		
	ation West H Popula 382 11 072 2 803 6 680 13 670 4 579 3 679 11 567 15 096 25	ationWest Bank PopulationDensity (capita/kn)38211573382115730722146803668468013620670470957933676791139156715121909625687	

Table (2): Population Distribution in the West Bank Governorates

3.3 Climate

Jericho

Total

Mediterranean climate is prevailing in the West Bank which is characterized as hot-dry in summer and wet-cold in winter (UNEP, 2003). In summer, the average monthly temperature ranges between 20.8 to 30 °C, whereas in winter, it ranges between 8.7 to 14 °C (ARIJ, 2015). The mean average relative humidity in the West Bank ranges between 52 and 69%. The average monthly evaporation ranges between 134 mm and 175 mm (PMD, 2013).

50,025

2,888,931

2

100

88

-

The West Bank rainy season usually extends from early October to early May. Most of the West Bank rain falls during winter from December to February (PWA, 2013).

Based on the rainfall map (see Figure 7), the long-term annual average rainfall in the West Bank is 420 mm. The rainfall map (raster) was manipulated by GIS to estimate the annual areal average rainfall for the different West Bank governorates (see Table 3).

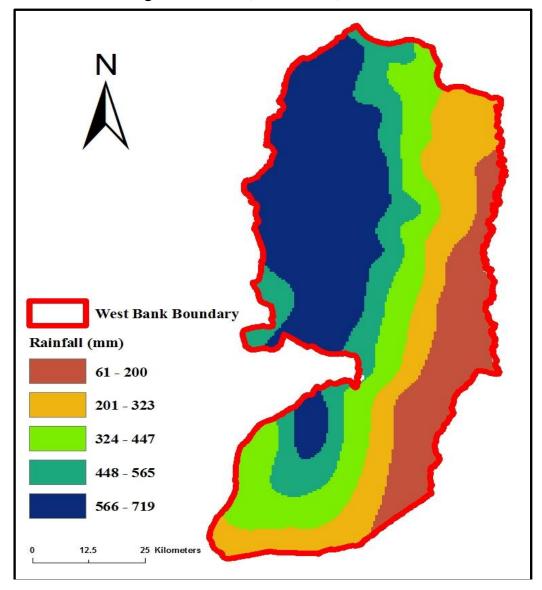


Figure (7): Long Term Annual Average Rainfall Distribution in the West Bank

(source: HEC, 2018)

Governorate	Rainfall (mm)				
Jericho	177.8				
Hebron	374.8				
Jerusalem	421.2				
Bethlehem	267.6				
Jenin	536.3				
Ramallah & Al-Bireh	536.6				
Salfit	634.6				
Tubas	270.5				
Tulkarm	601.3				
Qalqilya	609.0				
Nablus	518.5				

Table (3): Annual Areal Average Rainfall of Different West BankGovernorates (source: HEC, 2018)

3.4 Land Use

The land use map of the West Bank is classified into seven categories: Arable Land (supporting grains), Built-up Areas, Irrigated Farming (supporting vegetables), Israeli Settlements, Permanent Crops (grapes, olives, citrus and other fruits trees), Rough Grazing/Subsistence Farming and Woodland/Forest. Most of the West Bank (62%) is classified as Rough Grazing/Subsistence Farming as shown in Figure (8).

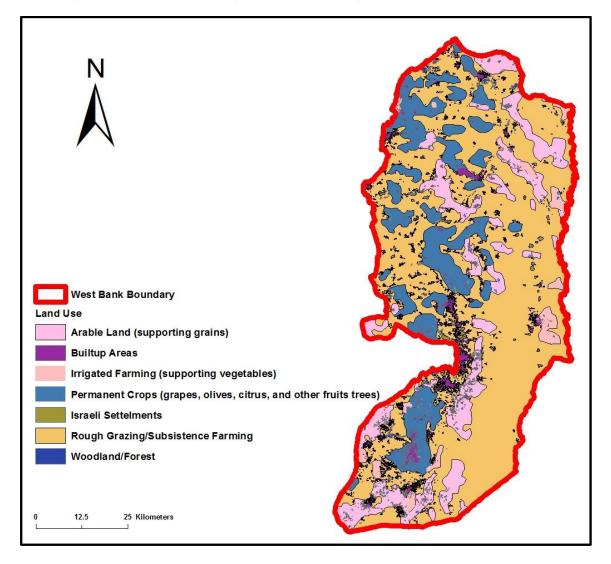


Figure (8): Land Use Map of the West Bank (source: GeoMOLG, 2018)

3.5 Domestic Water Supply-Demand Gap

In the West Bank, groundwater (from wells and springs) besides the purchased (from Israeli water company, Mekorot) are considered as the main water resources available for Palestinians for different uses. In 2017, the total available amount of water for different purposes is 182 MCM. However, 86 MCM were obtained from groundwater wells, springs provide nearly 24 MCM and 73 MCM is purchased from Mekorot (PWA, 2017).

In 2017, the total water supply for domestic use in the West Bank is about 117 MCM. Additionally, the total demand of water for domestic use in the West Bank is 143 MCM (based on a water demand of 150 l/c/d, according to WHO standards). Moreover, the total amount of water consumed for domestic use in the West Bank is 84 MCM as shown in Table (4). Based on the Table (4), the DWSD gap in the West Bank for the year 2017 was 32 MCM and the DWSD gap (including losses) was nearly 60 MCM. Additionally, it is clear that the West Bank governorates have DWSD gap ranges between 0.2 and 13.5 MCM (PWA, 2017).

Governorate	Population (2017)	Water Demand* (MCM)	Water Supply (MCM)	Water Consumption (MCM)	DWSD Gap (MCM)	Actual DWSD Gap (MCM)
Jenin	315,382	17.3	8.2	5.8	9.1	11.5
Tubas	61,072	3.3	3.1	2.3	0.2	1.0
Tulkarm	186,803	10.2	10.4	6.4	***	3.8
Nablus	388,680	21.3	14.5	10.0	6.8	11.3
Qalqiliya	112,670	6.2	8.2	6.1	***	0.1
Salfit	75,679	4.1	3.2	2.6	0.9	1.5
Ramallah & Al-Bireh, and Jerusalem	484,333**	26.5	25.2	20.4	1.3	6.1
Jericho	50,025	2.7	6.4	4.3	***	***
Bethlehem and Hebron****	932,374	51.1	37.6	26.2	13.5	24.9
West Bank	2,607,018	142.7	116.8	84.1	31.8	60.2

Table (4): DWSD Gap in the Different West Bank Governorates

* Needed quantity of water is calculated based on a water demand of 150 l/c/d, according to WHO standard.

**Data exclude those parts of Jerusalem which were annexed by Israeli Occupation in 1967. Where this part inhabited by 281,913 Palestinian citizens

whom holding Jerusalem identity card and no information is available about the water supplied for them.

*** Domestic water supply is greater than domestic water demand (sufficient water resources).

**** Due to water supply system in Bethlehem and Hebron governorates, separation of data for each governorate is not possible.

Chapter Four Results and Discussion

4.1 The Estimated Rooftop Rainwater Harvesting Volume

In the West Bank, the total rooftop areas are 78.3 km². whereas, the total built-up areas are 281 km² (5% of the total West Bank area). The potential volume of RRWH that could be harvested from the West Bank rooftops is estimated of about 37 MCM (see Table 5). From the table, it is clear that rooftops can annually harvest about 1.5% from the average West Bank rainfall volume (2384 MCM). Figure (9) illustrates the RRWH volume percentage for each governorate from the total West Bank RRWH volume. From the figure, Hebron governorate has the largest volume of RRWH which represents nearly 22% from the total volume of RRWH in the West Bank. This can be attributed to the high rooftop areas (26% from the total West Bank rooftop areas). Additionally, the potential volume of RRWH from Tubas and Jericho rooftops account for 1.5% and 0.7% of the total West Bank RRWH volume, respectively. However, Jericho has much more rooftop areas than Tubas, the potential harvested RRWH volume is less than that of Tubas. This is due to the fact that the long term annual average rainfall in Jericho (177.8 mm) is less than that of Tubas (270.5 mm).

Governorate	Total Area (km²)	Built-up Areas (km ²)	Number of Buildings	Rooftop Areas (km ²)	(%)*	(%)**	Rainfall Volume (MCM)	RRWH Volume (MCM)	(%)***
Jericho	569	10	13,307	2.1	20	3	101.2	0.3	0.3
Hebron	1,040	77	119,559	20.2	26	26	389.8	8.2	2.1
Jerusalem	358	37	25,273	4.6	12	6	150.8	2.2	1.4
Bethlehem	616	27	36,952	6.8	25	9	164.9	2.8	1.7
Jenin	550	23	65,263	9.9	43	13	295.0	4.8	1.6
Ramallah & Al- Bireh	843	39	58,705	11.0	29	14	452.3	6.1	1.3
Salfit	206	7	17,724	2.5	37	3	130.7	1.4	1.1
Tubas	417	5	11,826	1.6	31	2	112.8	0.5	0.5
Tulkarm	273	21	36,480	5.7	27	7	164.2	3.1	1.9
Qalqilya	159	7	20,469	3.1	45	4	96.8	1.7	1.7
Nablus	627	28	66,741	10.9	39	14	325.1	5.7	1.7
Total	5,658	281	472,299	78.3	28	100	2383.5	36.6	1.5

Table (5): Potential Volume of RRWH in the Different West Bank Governorates

RRWH= rooftop rainwater harvesting.

*Percentage of governorate rooftop areas from the governorate built-up areas.

**Percentage of governorate rooftop areas from the total West Bank rooftop areas.

***Percentage of RRWH volume from rainfall volume.

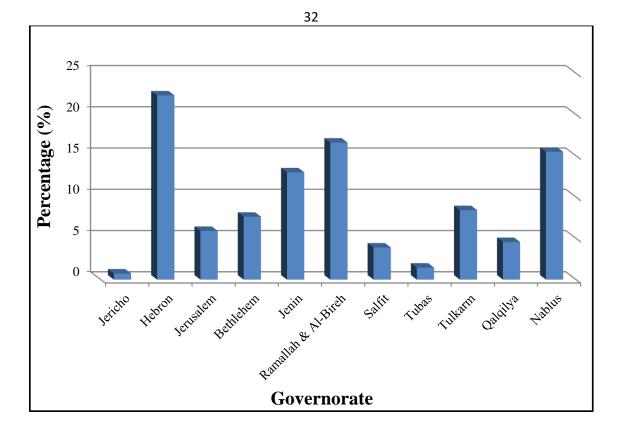


Figure (9): Percentage of RRWH Volume for each Governorate from the Total West Bank

RRWH Volume

4.2 Rooftop Rainwater Harvesting to Alleviate Domestic Water Shortage

4.2.1 Rooftop Rainwater Harvesting to Alleviate Domestic Water Supply-Demand Gap

The main purpose for implementation of the RRWH technique in the West Bank is to alleviate the domestic water shortage. Based on the DWSD gap analysis in section 3.5 (see Table 4), the DWSD gap in the West Bank for the year 2017 amounted to 32 MCM and the volume of RRWH that could be harvested from the West Bank rooftops is nearly 37 MCM. Thus, the adoption of RRWH can satisfy the DWSD gap in Tubas, Salfit, Ramallah & Al-Bireh, and Jerusalem governorates as shown in Figure (10).

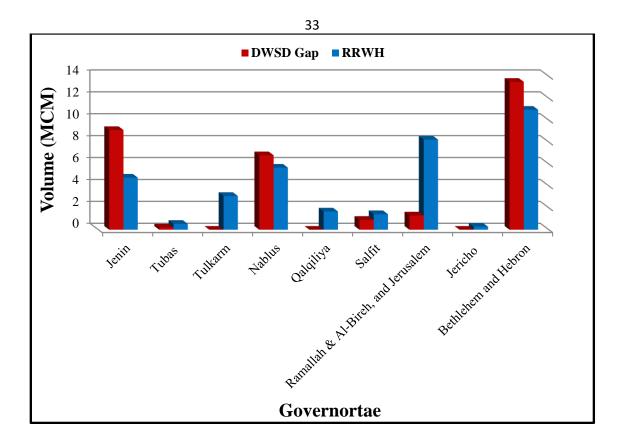


Figure (10): DWSD Gap and RRWH Volume in the Different West Bank Governorates

4.2.2 Rooftop Rainwater Harvesting to Alleviate Domestic Water Shortage in Water Poor Areas

Based on the developed DWP map by (Shadeed et al., 2019) (see Figure 4), Jenin, Tubas, Nablus, Hebron and Bethlehem governorates are under high to very high domestic water poverty.

Table (6) represents the DWSD gap after adopting of RRWH in the highly domestic WP areas. From the table, the implementation of RRWH can reduce the DWSD gap in Jenin from 9.1 MCM to 4.3 MCM, in Bethlehem and Hebron from 13.5 MCM to 2.5 MCM and from 6.8 MCM to 1.1 MCM in Nablus. In Tubas, Salfit, Ramallah & Al-Bireh, and Jerusalem governorates the implementation of RRWH can satisfy the DWSD gap.

Furthermore, the adoption of RRWH in the high to very high domestic water poverty areas can save nearly 16% to 28% of domestic water demand in these areas.

 Table (6): Adopting of RRWH to Alleviate Domestic Water Shortage in Highly Domestic WP Areas

Governorate	DWP classes	DWSD Gap (MCM)	RRWH Volume (MCM)	DWSD Gap after Adopting of RRWH (MCM)	PDWS (%)
Jenin	Very high	9.1	4.8	4.3	27.5
Tubas	High	0.2	0.5	-	16.1
Tulkarm	Moderate	-	3.1	-	30.2
Nablus	High	6.8	5.7	1.1	26.6
Qalqiliya	Very Low	-	1.7	-	26.9
Salfit	Moderate	0.9	1.4	-	34.7
Ramallah & Al-Bireh, and Jerusalem	Low and Moderate	1.3*	8.2	-	31.1
Jericho	Low	-	0.3	-	10.0
Bethlehem and Hebron	High and Very high	13.5	11.0	2.5	21.4

WP= water poor, DWP= domestic water poverty, DWSD= domestic water supply-demand, RRWH= rooftop rainwater harvesting, PDWS= potential for domestic water saving.

*Data exclude those parts of Jerusalem which were annexed by Israeli Occupation in 1967. Where this part inhabited by 281,913 Palestinian citizens whom holding Jerusalem identity card and no information is available about the water supplied for them.

35

4.2.3 Rooftop Rainwater Harvesting to Alleviate Domestic Water Shortage in the Domestic Rainwater Harvesting Suitability Areas.

Depending on Shadeed et al. (2019), 60% of the total areas in the West Bank are classified as high to very high DRWHS areas (see Figure 5). The adoption of RRWH in these areas can generate 32 MCM (89% of the total RRWH volume in the West Bank) as present in Table (7). Accordingly, the adoption of RRWH in the high to very high DRWHS areas can satisfy the DWSD gap in Tubas, Salfit, Ramallah & Al-Bireh, and Jerusalem governorates and reduce the gap to 4.7 MCM, 1.4 MCM and 4.7 MCM in Jenin, Nablus, Bethlehem and Hebron governorates, respectively (see Table 8). The implementation of RRWH in these areas can save nearly 23% of the domestic water demand in the West Bank. The saved amount of domestic water demand after adopting of RRWH in the high to very high DRWHS areas ranged from 12% to 34% for all of the West Bank governorates except Jericho.

However, 28% of the total West Bank areas are classified as very high DRWHS. The total rooftop areas located in the very high DRWHS class is nearly 49 Km². From which 25 MCM (67% from the total West Bank RRWH volume) can be harvested (see Figure 11). Moreover, 35% of this volume is being harvested from Ramallah & Al-Bireh and Nablus governorates.

Governorate	RRWH From Very High DRWHS Class (MCM)	RRWH From High DRWHS Class (MCM)	RRWH From Moderate DRWHS Class (MCM)	RRWH From Low and Very Low DRWHS Classes (MCM)	Total (MCM)
Jericho	0.006	0.010	0.012	0.242	0.27
Hebron	3.793	2.515	1.580	0.235	8.12
Jerusalem	1.377	0.518	0.241	0.022	2.16
Bethlehem	1.940	0.567	0.247	0.027	2.78
Jenin	3.121	1.259	0.345	0.017	4.74
Ramallah & Al-Bireh	4.397	1.124	0.492	0.059	6.07
Salfit	1.194	0.208	0.021	-	1.42
Tubas	0.151	0.227	0.136	0.018	0.53
Tulkarm	2.799	0.251	0.025	-	3.08
Qalqilya	1.462	0.174	0.027	0.001	1.66
Nablus	4.294	1.069	0.287	0.015	5.66
Total	24.534	7.923	3.415	0.635	36.51

RRWH= rooftop rainwater harvesting, DRWHS= domestic rainwater harvesting suitability.

Thus, the implementation of RRWH in this class could be satisfying the DWSD gap in Salfit, Ramallah & Al-Bireh, and Jerusalem governorates. Additionally, reduce the DWSD gap into 6 MCM in Jenin, .05 MCM in Tubas, 2.5 MCM in Nablus and 8 MCM in Bethlehem and Hebron governorates. The PDWS in this class ranged from 20% to 29% in Tulkarm, Nablus, Qalqiliya, Salfit, Ramallah & Al-Bireh, and Jerusalem governorates.

The high DRWHS class located in the West Bank (32% of total West Bank area) has total rooftop areas of 18 Km². The RRWH volume from this class is 8 MCM, which represents 22% of the total RRWH volume in the West Bank. The potential volume of RRWH in high DRWHS class could satisfy the DWSD gap in Tubas, Ramallah & Al-Bireh, and Jerusalem governorates.

Finally, adoption of RRWH in the moderate, low and very low DRWHS class can save nearly 3% of total domestic water demand in the West Bank. From the Figure (12), 46% to 91% of RRWH volume in Jerusalem, Bethlehem, Jenin, Ramallah & Al-Bireh, Salfit, Tulkarm, Qalqilya, Hebron and Nablus governorates could be harvested from the very high DRWHS areas. However, 43% and 28% of RRWH volume in Tubas governorate can be harvested from high and very high DRWHS classes, respectively. Moreover, 90% of potential volume of RRWH in Jericho governorate can be harvested from low to very low DRWHS classes.

Governorates	DWSD Gap (MCM)	RRWH Volume (MCM)	DWSD Gap after Adopting of RRWH (MCM)	PDWS (%)
Jenin	9.1	4.38	4.7	25.3
Tubas	0.2	0.38	-	11.5
Tulkarm	-	3.05	-	29.9
Nablus	6.8	5.36	1.4	25.2
Qalqiliya	-	1.64	-	26.4
Salfit	0.9	1.40	-	34.2
Ramallah & Al-Bireh, and Jerusalem	1.3*	7.42	-	28.0
Jericho	-	0.02	-	0.6
Bethlehem and Hebron	13.5	8.82	4.7	17.3

Table (8): RRWH Volume from High and Very High DRWHS Classes

RRWH= rooftop rainwater harvesting, DRWHS= domestic rainwater harvesting suitability, DWSD= domestic water supply-demand, PDWS= potential for domestic water saving.

* Data exclude those parts of Jerusalem which were annexed by Israeli Occupation in 1967. Where this part inhabited by 281,913 Palestinian citizens whom holding Jerusalem identity card and no information is available about the water supplied for them.

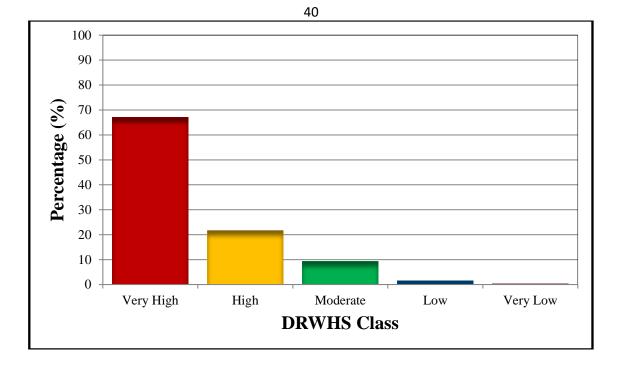
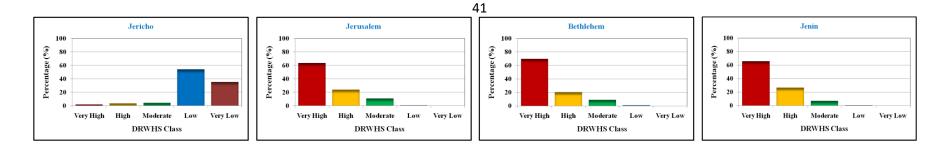
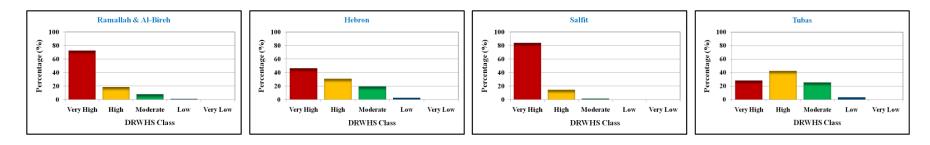


Figure (11): Percentage of RRWH Volume for Different DRWHS Classes in the West Bank





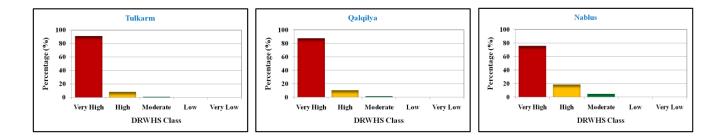


Figure (12): Percentage of RRWH Volume for Different DRWHS Classes in the Different West Bank Governorates

4.2.4 Rooftop Rainwater Harvesting to Alleviate Domestic Water Shortage in High Water Poor yet Highly Suitable Areas

Based on Shadeed et al. (2019), intersection map between DRWHS map and DWP map (see Figure 6), the high to very high DWP and high to very high DRWHS zones represent nearly 31% of the total West Bank area. The total rooftop areas in these zones are nearly 43 km². The RRWH that could be harvested from these zones account for 19 MCM (see Table 9). This volume contributes nearly 53% from total RRWH volume in the West Bank (see Figure 13). Additionally, 63% of this volume can be harvested from Nablus and Hebron governorates.

From Table (9), it is clear that 83% to 95% of RRWH volume from Nablus, Jenin, Bethlehem and Hebron governorates could be generated from rooftops within these zones. However, the adopting of RRWH in these zones can satisfy the DWSD gap in Tubas governorate and reduce the gap in the most of the West Bank governorates as presented in Table (10). In the West Bank, the adopting of RRWH in these zones can save nearly 14% of the domestic water demand.

However, VHP/VHS zone (7% of the total West Bank area) generates the highest volume of RRWH (7 MCM) which presents nearly 19% of total volume of RRWH in the West Bank. In this zone, the PDWS in Jenin governorate is 18%. Figure (14) illustrates the percentage of RRWH volume for different DWP-DRWHS intersection zones in the different West Bank governorates. From the figure, 46% of RRWH in Hebron governorate and 65% of RRWH in Jenin governorate can be harvested from VHP/VHS zone. However, 76% and 67% of RRWH from Nablus and Bethlehem governorates can be harvested from HP/VHS zone. Additionally, 43 % of Tubas RRWH can be harvested from HP/HS zone.

Adopting of RRWH in the very high poor yet highly suitable zones (15% of the total West Bank area) generates nearly 11 MCM (30% of total volume of RRWH in the West Bank). Hebron governorate contributes about 61% of this volume. Thus, the adoption of RRWH in these zones can save nearly 25% and 13% of domestic water demand in Jenin, Bethlehem and Hebron governorates, respectively (see Table 11).

The implementation of RRWH in the high WP yet suitable zones (16% of the total West Bank area) harvest nearly 8 MCM (23% of the total RRWH volume in the West Bank). Moreover, 65% of this RRWH volume generated from Nablus governorate. The adopting of RRWH in these areas saves nearly 11% and 25% in Tubas and Nablus governorates, respectively (see Table 12).

		-	RRWH Volume to			
Governorate	(VHP/VHS) Zone	(VHP/HS) Zone	(HP/VHS) Zone	(HP/HS) Zone	Total	Governorate RRWH Volume (%)
Hebron	3.771	3.003	0.023	0.009	6.805	83.33
Jerusalem	-	-	0.001	-	0.001	0.07
Bethlehem	0.020	0.009	1.868	0.551	2.449	87.88
Jenin	3.089	1.252	0.005	0.004	4.351	91.49
Ramallah & Al-Bireh	-	-	-	0.001	0.002	0.02
Salfit	-	-	0.027	0.008	0.034	2.42
Tubas	-	-	0.151	0.227	0.378	71.02
Tulkarm	0.006	0.002	-	-	0.008	0.25
Qalqilya	-	-	0.002	-	0.002	0.12
Nablus	-	-	4.289	1.067	5.357	94.56
Total	6.886	4.266	6.366	1.868	19.386	53.00

Table (9): RRWH Volume from High WP yet Highly Suitable Areas

RRWH= rooftop rainwater harvesting, WP= water poor, VHP/VHS= very high poverty/very high suitability, VHP/HS= very high poverty/high suitability, HP/VHS= high poverty/very high suitability, HP/HS= high poverty/high suitability.

Governorate	DWSD Gap (MCM)	RRWH Volume (MCM)	DWSD Gap after Adopting of RRWH (MCM)	PDWS (%)
Jenin	9.1	4.351	4.7	25.15
Tubas	0.2	0.378	-	11.46
Tulkarm	-	0.008	-	0.08
Nablus	6.8	5.357	1.4	25.15
Qalqiliya	-	0.002	-	0.03
Salfit	0.9	0.034	0.9	0.84
Ramallah & Al-Bireh, and Jerusalem	1.3*	0.003	1.3	0.01
Jericho	-	-	-	-
Bethlehem and Hebron	13.5	9.253	4.2	18.11

Table (10): Adopting of RRWH to Alleviate Domestic Water Shortage inthe Domestic WP yet Suitable Areas in the West Bank

RRWH= rooftop rainwater harvesting, WP= water poor, DWSD= domestic water supplydemand, PDWS= potential for domestic water saving.

* Data exclude those parts of Jerusalem which were annexed by Israeli Occupation in 1967.

Where this part inhabited by 281,913 Palestinian citizens whom holding Jerusalem identity card and no information is available about the water supplied for them.

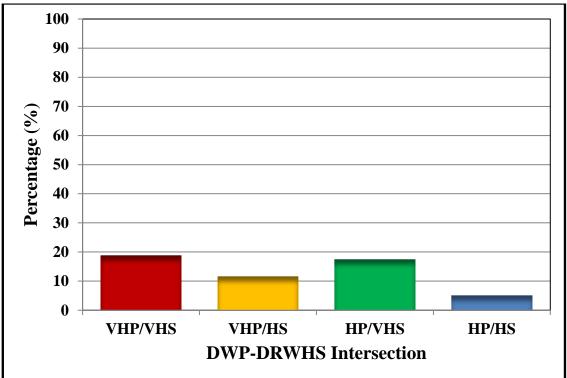
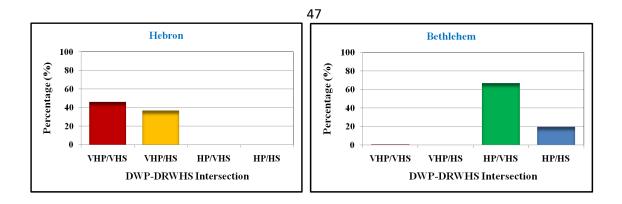
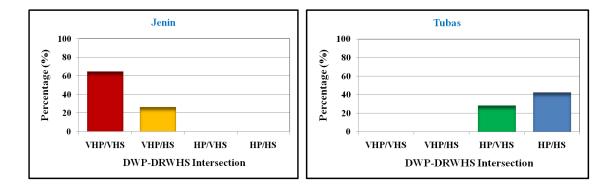


Figure (13): Percentage of RRWH Volume for Different DWP-DRWHS Intersection Zones in

the West Bank

46





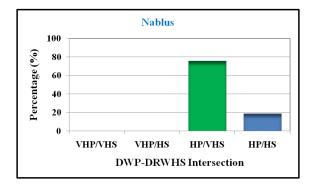


Figure (14): Percentage of RRWH Volume for Different DWP-DRWHS Intersection Zones in

the Different West Bank Governorates

Table (11): Adopting of RRWH to Alleviate Domestic Water Shortage in the Very High WP yet Suitable Areas in the

West Bank

	VHP/VHS			VH	P/HS	VHP/VHS and VHP/HS			
Governorate	DWSD Gap (MCM)	RRWH Volume (MCM)	DWSD Gap after Adopting RRWH (MCM)	RRWH Volume (MCM)	DWSD Gap after Adopting RRWH (MCM)	RRWH Volume (MCM)	DWSD Gap after Adopting RRWH (MCM)	PDWS (%)	
Jenin	9.1	3.089	6.0	1.252	7.85	4.341	4.8	25.09	
Tubas	0.2	-	0.2	-	0.20	-	0.2	-	
Tulkarm	_	0.006	-	0.002	-	0.008	-	0.08	
Nablus	6.8	-	6.8	-	6.80	-	6.8	-	
Qalqiliya	-	-	-	-	-	-	-	-	
Salfit	0.9	-	0.9	-	0.90	-	0.9	-	
Ramallah & Al-Bireh, and Jerusalem	1.3	-	1.3	-	1.30	-	1.3	-	
Jericho	-	-	-	-	-	-	-	-	
Bethlehem and Hebron	13.5	3.791	9.7	3.012	10.49	6.803	6.7	13.31	

RRWH= rooftop rainwater harvesting, WP= water poor, VHP/VHS= very high poverty/very high suitability, VHP/HS= very high poverty/high

suitability, DWSD= domestic water supply-demand, PDWS= potential for domestic water saving.

Bank									
		HP/V	/HS	HP	/HS	HP/VHS and HP/HS			
Governorates	DWSD Gap (MCM)	RRWH Volume (MCM)	DWSD Gap after Adopting RRWH (MCM)	RRWH Volume (MCM)	DWSD Gap after Adopting RRWH (MCM)	RRWH Volume (MCM)	DWSD Gap after Adopting RRWH (MCM)	PDWS (%)	
Jenin	9.1	0.005	9.1	0.004	9.1	0.009	9.1	0.05	
Tubas	0.2	0.151	-	0.227	-	0.378	-	11.46	
Tulkarm	-	-	-	-	-	-	-	-	
Nablus	6.8	4.289	2.5	1.067	5.7	5.357	1.4	25.15	
Qalqiliya	-	0.002	-	-	-	0.002	-	0.03	
Salfit	0.9	0.027	0.9	0.008	0.9	0.034	0.9	0.84	
Ramallah & Al-Bireh, and Jerusalem	1.3	0.001	1.3	0.002	1.3	0.003	1.3	0.01	
Jericho	-	-	-	_	-	-	-	-	
Bethlehem and Hebron	13.5	1.891	11.6	0.560	12.9	2.451	11.0	4.80	

Table (12): Adopting of RRWH to Alleviate Domestic Water Shortage in the High WP yet Suitable Areas in the West

RRWH= rooftop rainwater harvesting, WP= water poor, HP/VHS= high poverty/very high suitability, HP/HS= high poverty/high suitability, DWSD= domestic water supply-demand, PDWS= potential for domestic water saving.

Chapter Five Conclusions and Recommendations

5.1 Conclusions

The adoption of rooftop rainwater harvesting (RRWH) to alleviate the domestic water shortage in the West Bank, Palestine was evaluated in this study. Based on the long term average annual rainfall and rooftop areas, the potential volume of RRWH in the different West Bank governorates was estimated. Depending on the available domestic water poverty (DWP) map, domestic rainwater harvesting suitability (DRWHS) map and domestic water poverty-domestic rainwater harvesting suitability (DRWHS) map and domestic water poverty-domestic rainwater harvesting suitability (DRWHS) map and domestic water poverty-domestic rainwater harvesting suitability (DRWHS) map and domestic water poverty-domestic rainwater harvesting suitability (DWP-DRWHS) intersection map, the RRWH volume from these areas were calculated. GIS was used to estimate the area and average areal annual rainfall for each rooftop through spatial join tool. Field calculator was used to multiply area, rainfall and R_C value together.

Depending on the PWA data the domestic water supply-demand (DWSD) gap in the West Bank was nearly 32 MCM. According to this study, 37 MCM could be harvested from the West Bank rooftop areas. Thus, the implementation of RRWH can satisfy the DWSD gap in the West Bank. Additionally, the West Bank rooftops can harvest nearly 1.5% of total West Bank rainfall. However, the estimated RRWH volume is a potential one as it is not practiced yet in most of the West Bank governorates specially in urban areas.

The results of this study show that, the adoption of RRWH in the high to very high DRWHS classes can harvest nearly 32 MCM. The potential for domestic water saving (PDWS) from implementation of RRWH in the high to very high domestic water poor areas ranged from 16 to 28%. However, 25 MCM can harvest from very high DRWHS class and eight MCM can be harvested from high DRWHS class. Additionally, 19 MCM could be harvested from high water poor yet highly suitable zones in the West Bank.

In this study, the estimated RRWH volumes are subjected to some uncertainty reasons. The available buildings shapefile from the Geomolg does not mapped the entire rooftops in the West Bank and thus needs to be updated regularly. The used map was developed by one of the most commonly used interpolation technique (the IDW one). However, there are different technique (e.g. Spline and Kriging) which can be used to end up with different rainfall spatial patterns that might affect the obtained results. Although, this research thesis managed to provides a realistic estimation of the potential RRWH volumes in the West Bank.

To conclude, this thesis can provide key decision makers with robust outputs that could be successfully implemented toward a sustainable water resources management in Palestine.

5.2 **Recommendations**

Based on this research outputs, it is recommended to:

 Adopt RRWH as a viable strategy to sustainably satisfy water needs for domestic use mainly in the highly domestic water poor areas in the West Bank.

- 2. Raise the public awareness in the water poor areas regarding the importance of adopting RRWH to alleviate the domestic water shortage in these areas.
- 3. Use of DRWHS map to prioritize the use of RRWH with emphasis on high to very high domestic water poor areas.
- 4. Propose the optimal tank size (cistern) to collect the potential amount of RRWH which can be used to bridge the increasing DWSD gap in most of the West Bank governorates given the uncertain water supply.
- 5. Conduct a sensitivity analysis by changing the rainfall interpolation techniques to best map the actual areal rainfall extent in the West Bank and accordingly to update the RRWH estimation values.
- Study the economic feasibility (cost-benefit analysis) of adopting RRWH techniques in Palestine.

References

- Abdul –Hamid, M. (2008). Rainwater harvesting for domestic uses in two Palestinian Rural Areas with emphasis on quality and quantity. Master thesis, Birzeit University. Palestine
- Abdulla, F. A., & Al-Shareef, A. W. (2009). Roof rainwater harvesting systems for household water supply in Jordan. Desalination, 243, 195-207. doi:0.1016/j.desal.2008.05.013
- Adham, A., Riksen, M., Ouessar, M., & Ritsema, C. (2016).
 Identification of suitable sites for rainwater harvesting structures in arid and semi-arid regions: A review. International Soil and Water Conservation Research, 4. doi: 10.1016/j.iswcr.2016.03.001
- Adugna, D., Jensen, M. B., Lemma, B., & Gebrie, G. S. (2018).
 Assessing the Potential for Rooftop Rainwater Harvesting from Large Public Institutions. Int. J. Environ. Res. Public Health, 15. doi:10.3390/ijerph15020336
- Al-Adamat, R. (2008). GIS as a decision support system for siting water harvesting ponds in Jordan. Journal of Environmental Assessment Policy and Management, 10 (2), 189-206. doi: 0.1142/S1464333208003020.
- Al-Adamat, R., Al Ayyash, S., Al-Amoush, H., Al-Meshan, O., Rawajfih, Z., Shdeifat, A., & AlFarajat, M. (2012). The combination

of indigenous knowledge and geo- informatics for water harvesting sitting in the Jordanian Badia. Journal of Geo- graphic Information System, 4, 366-376.doi:10.4236/jgis.2012.44042

- Al-Adamat, R., Diabat, A., & Shatnawi, G. (2010). Combining GIS with multicriteria decision making for siting water harvesting ponds in Northern Jordan. Journal of Arid Environments, 74, 1471-1477. doi: 10.1016/j.jaridenv.2010.07.001
- Aladenola, O. O., & Adeboye, O. B. (2010). Assessing the Potential for Rainwater Harvesting. Water Resources Management, 24, 2129-2137. doi:10.1007/s11269-009-9542-y
- Al-Houri, Z. M., Abu-Hadba, O. K., & Hamdan, K. A. (2014). The Potential of Roof Top Rain Water Harvesting as a Water Resource in Jordan: Featuring Two Application Case Studies. International Journal of Environmental, Ecological, Geological and Mining Engineering, 8
- ARIJ (Applied Research Institute Jerusalem). (2012).
 Environmental Data Base, Report (2012)
- ARIJ (Applied Research Institute Jerusalem). (2015). Status of the environment in the state of Palestine.

- Barnes, D. A. (2009). Assessment of Rainwater Harvesting In Northern Ghana. Master thesis, Massachusetts Institute of Technology.
- Bocanegra-Martínez, A., Ponce-Ortega, J. M., Nápoles-Rivera, F., Serna-González, M., Castro-Montoya, A. J., & El-Halwagi, M. M. (2014). Optimal design of rainwater collecting systems for domestic use into a residential development. Resources, Conservation and Recycling, 84, 44-56. doi:10.1016/j. resconrec.2014.01.001
- Brown, A., & Matlock, M. (2011). A Review of Water Scarcity Indices and Methodologies. Sustain. Consortium, White Paper, 106
- Cowden, J. R. (2008). Planning and adaptation measures for urban slum Communities in West Africa: stochastic rainfall modeling applied to domestic rainwater harvesting and climate change adaptation. Master thesis, Michigan Technological University.
- Critchley, W., Siegert, K., & Chapman, C. (1991). Water harvesting:
 A Manual for the Design and Construction of Water Harvesting
 Schemes for Plant Production. Rome: Food and Agriculture
 Organization of the United Nations.
- Cullis, J., & Görgens, A. (2015). Water poverty mapping as a tool for the effective allocation of resource to address water poverty in South Africa

- Cullis, J., & O'Regan, D. (2004). Targeting the water-poor through water poverty mapping. Water Policy, 6, 397-411. doi: 10.2166/wp.2004.0026
- Dabiri, D., Alipor, A., Azad, B., & Fatahi, A. (2016). Site Selection of In-situ and Ex-situ Methods of Rain Water Harvesting in the Arid Regions of Iran. International Research Journal of Engineering and Technology, 3, 270-276
- Despins, C., Farahbakhsh, K., & Leidl, C. (2009). Assessment of rainwater quality from rainwater harvesting systems in Ontario, Canada. Journal of Water Supply Research and Technology-aqua, 58, 117-134. doi:10.2166/aqua.2009.013
- Farreny, R., Morales-Pinzón, T., Guisasola, A., Taya, C., Rieradevall, J., & Gabarrell, X. (2011). Roof selection for rainwater harvesting: quantity and quality assessments in Spain. Water Research, 45, 3245 -3254. doi:10.1016/j. watres .2011.03.036
- Fooladman, H. R., & Sepaskhah, A. R. (2004). Economic analysis for the production of four grape cultivars using microcatchment water harvesting systems in Iran. J Arid Environ, 58, 525-533. doi: 10.1016/j. jaridenv.2004.01.001
- GeoMOLG. (2018). Geomolg data set. Available at: https://datamolg.opendata.arcgis.com/datasets. Ministry of Local Government, Ramallah, Palestine

- Ghani, M., Arshad, M., Shabbir, A., Shakoor, A., Mehmood, N., & Ahmad, I. (2013). Investigating of potential water harvesting sites at Potohar using modeling approach. Pakistan Journal of Agricultural Sciences, 50(4), 723-729
- Ghisi, E., Montibeller, A., & Schmidt, R. W. (2006). Potential for potable water savings by using rainwater: An analysis over 62 cities in southern Brazil. Building and Environment, 41, 204-210. doi:10.1016/j. buildenv .2005.01.014
- Ghisi, E., Tavares, D. F., & Rocha, V. L. (2009). Rainwater harvesting in petrol stations in Brasília: potential for potable water savings and investment feasibility analysis. Resources, Conservation and Recycling, 54, 79-85. doi:10.1016/j. resconrec.2009.06.010
- González, A. C. (2012). Study to analyze the viability of rainwater catchment from roofs for its reuse in Tegucigalpa, Honduras. Master thesis of Science, Colorado State University.
- Gould, J., & Nissen-Petersen, E. (1999). Rainwater Catchment Systems for Domestic Supply: Design, Construction and Implementation. Intermediate Technology Publications, London
- Hari, D., Reddy, K. R., Vikas, K., Srinivas, N., & Vikas, G. (2018).
 Assessment of rainwater harvesting potential using GIS. IOP

Conference Series: Materials Science and Engineering, 330. doi:10.1088/1757-899X/330/1/012119

- HEC (Hydro-Engineering Consultancy). (2018). GIS database.
 Ramallah, Palestine
- Imteaz, M. A., Adeboye, O. B., Rayburg, S., & Shanableh, A. (2012).
 Rainwater harvesting potential for southwest Nigeria using daily water balance model. Resources, Conservation and Recycling, 12, 51-55. doi:10.1016/j. resconrec .2012.02.007
- Isaac, J., Gigliol, I., & Hilal, J. (2008). Domestic Water Vulnerability Mapping in the West Bank /Occupied Palestinian Territory. Applied Research Institute, Jerusalem
- Jemmali, H., & Matoussi, M. S. (2012). A multidimensional analysis
 of water poverty at local scale: application of improved water
 poverty: index for Tunisia. Water Policy, 15.
 doi:10.2166/wp.2012.043
- Lancaster, B. (2006). Guiding principles to welcome rain into your life and landscape. Rainwater Harvesting for Drylands and Beyond, 1. Rainsource Press, Tucson, Arizona
- Li, X., & Gong, J. (2002). Compacted micro catchments with local earth materials for rainwater harvesting in the semiarid region of

China. Journal of Hydrology, 257, 134–144. doi: 10.1016/S0022-1694(01)00550-9

- Liaw, C., & Chiang, Y. (2014). Framework for assessing the rainwater harvesting potential of residential buildings at a national level as an alternative water resource for domestic water supply in taiwan. Water 2014, 6, 3224-3246. doi:10.3390/w6103224
- Liuzzo, L., Notaro, V., & Freni, J. (2016). A Reliability Analysis of a Rainfall Harvesting System in Southern Italy. Water, 8. doi:10.3390/w8010018
- Lizárraga-Mendiola, L., Vázquez-Rodríguez, G., Blanco-Piñón, A., Rangel-Martínez, Y., & González-Sandoval, M. (2015). Estimating the Rainwater Potential per Household in an Urban Area: Case Study in Central Mexico. Water, 7, 4622-4637. doi:10.3390/w7094622
- Mahmoud, S. H., & Alazba, A. A. (2014). The potential of in situ rainwater harvesting in arid regions: developing a methodology to identify suitable areas using GIS-based decision support system. Arabian Journal Geosciences, 5, 5167-5179. doi: 10.1007/s12517-014-1535-3
- Manandhar, S., Pandey, V. P., & Kazama, F. (2012). Application of Water Poverty Index (WPI) in Nepalese Context: A Case Study of

Kali Gandaki River Basin (KGRB). Water Resources Management, 26, 89-107. doi:10.1007/s11269-011-9907-x

- Mati, B., De Bock, T., Malesu, M., Khaka, E., Oduor, A., Meshack, M., & Oduor, V. (2006). Mapping the Potential of Rainwater Harvesting Technologies in Africa. A GIS Overview on Development Domains for the Continent and Ten Selected Countries. Technical Manual No. 6. World Agroforestry Centre (ICRAF), Netherlands Ministry of Foreign Affairs, Nairobi, Kenya, 126 pp
- Mbilinyi, B. P., Tumbo, S. D., Mahoo, H. F., & Mkiramwinyi, F. O. (2007). GIS-based decision support system for identifying potential sites for rainwater harvesting. Physics and Chemistry of the Earth, 32, 1074-1081. doi: 10.1016/j.pce.2007.07.014
- Mbua, R. L. (2013). Water Supply in Buea, Cameroon: Analysis and the Possibility of Rainwater harvesting to stabilize the water demand. Master thesis, Brandenburg University of technology
- Molle, F., & Mollinga, P. (2003). Water poverty indicators: conceptual problems and policy issues. Water Policy, 5, 529-544. doi:10.2166/wp.2003.0034
- Mourad, K., & Berndtsson, R. (2011). Potential water saving from rainwater harvesting in Syria. VATTEN, 67, 113-117.

- Mwenge Kahinda, J., Lillie, E. S. B., Taigbenu, A. E., Taute, M., & Boroto, R. J. (2008). Developing suitability maps for rainwater harvesting in South Africa. Physics and Chemistry of the Earth, 33, 788-799. doi:10.1016/j. pce .2008.06.047
- Mwenge Kahinda, J., Taigbenu, A. E., & Boroto, R. J. (2007).
 Domestic rainwater harvesting to improve water supply in rural South Africa. J. Phys. Chem. Earth, 32, 1050-1057. doi:10.1016/j. pce .2007.07.007
- Ngigi, S. N. (2003). Rainwater harvesting for improved food security.
- O'Brien, O. (2014). Domestic Water Demand for Consumers with Rainwater Harvesting Systems. Master thesis, Stellenbosch University
- Pawar-Patil, V. S., & Mali, S. P. (2013). Potential Roof Rain Water Harvesting in Pirwadi Village of Kolhapur District, Maharashtra (India) - A Geospatial Approach. Journal of Research in Humanities and Social Sciences, 1, 19-24. doi:10.13140/RG.2.1.2985.0328
- PCBS. (2017). Final result of Population, Housing, and Establishment Census 2017. Palestinian Central Bureau of Statistics, Ramallah, Palestine

- PMD (Palestinian Metrological Department). (2013). Climatic Bulletin 2013. Ministry of Transport, Meteorological Authority, Ramallah, Palestine
- Prinz, D., & Singh, A. (2000). Technological Potential for Improvements of Water Harvesting
- PWA (Palestinian Water Authority). (2011). Annual Status Report on Water Resources, Water Supply, and Wastewater in the Occupied State of Palestine. Palestinian Water Authority, Ramallah, Palestine
- PWA. (2013). Status report of water resources in the occupied state of Palestine. Palestinian Water Authority, Ramallah, Palestine
- PWA. (2017). Water Information System. Palestinian Water Authority, Ramallah, Palestine
- Rijsberman, F. (2003). Can development of water resources reduces poverty? Water Policy, 5(5), 399-412. doi: 10.2166/wp.2003.0025
- Salameh, E. (2000). **Redefining the water poverty index**. Water International, 25(3), 469-473. doi:10.1080/02508060008686855
- Sazakli, E., Alexopoulos, A., & Leotsinidis, M. (2007). Rainwater harvesting. Quality assessment and utilization in Kefalonia Island,

Greece. Water Res, 41, 2039-2047. doi:10.1016/j. watres. 2007.01.037

- Sen, A. K. (1999). **Development as Freedom**. Oxford: Clarendon Press.
- Shadeed, S., & Lange, J. (2010). Rainwater harvesting to alleviate water scarcity in dry conditions: a case study in Faria Catchment, Palestine. Water Science and Engineering, 3(2), 132-143.doi:10.3882/j.issn.1674-2370.2010.02.002
- Shadeed, S., judeh, T., & Almasri, M. (2019). Developing a GISbased water poverty and rainwater harvesting suitability maps for domestic use in the Dead Sea region (West Bank, Palestine). Hydrol. Earth Syst. Sci, 23, 1581–1592. doi:10.5194/hess-23-1581-2019
- Sturm, M., Zimmermann, M., Schutz, K., Urban, W., & Hartung, H. (2009). Rainwater harvesting as an alternative water resource in rural sites in central northern Namibia. Physics and Chemistry of the Earth, 34, 776-785. doi:10.1016/j. pce .2009.07.004
- Sullivan, C. (2001). The potential for calculating a meaningful water poverty index. Water International, 26(4), 471-480. doi: 10.1080/02508060108686948

- Sullivan, C., & Meigh, J. (2003). Considering the Water Poverty Index in the context of poverty alleviation. Water Policy, 5, 513-528. doi: 10.2166/wp.2003.0033
- Sullivan, C., Meigh, J., & Lawrence, P. (2006). Application of the Water Poverty Index at Different Scales: A Cautionary Tale.
 Water International, 31(3), 412-426. doi:10.1080/02508060608691942
- Thomas, T. (1998). **Domestic water supply using rainwater harvesting**. Building research and information, 26(2), 94-101
- Thomas, T.H., & Martinson, D.B. (2007). Roofwater Harvesting: A Handbook for Practitioners. Delft, the Netherlands, IRC International Water and Sanitation Centre. (Technical Paper Series; no. 49)
- Traboulsi, H., & Traboulsi, M. (2015). Rooftop level rainwater harvesting system. Appl Water Sci. doi:10.1007/s13201-015-0289-8
- UNEP (United Nation Environment Programme). (2003). UNEP Desk Study on the Environment in the Occupied Palestinian Territories.
- Van der Vyver, C., & Jordaan, D. (2011). Water Poverty Mapping and its Role in Assisting Water Management. Communications of the IBIMA. doi: 10.5171/2011.941217

- Vialle, C., Sablayrolles, C., Lovera, M., Huau, M-C., Jacob, S., & Montrejaud-Vignoles M. (2012). Water quality monitoring and hydraulic evaluation of a household roof runoff harvesting system in France. Water Resources Management, 26(8), 2233-2241. doi: 10.1007/s11269-012-0012-6
- Villarreal, E. L., & Dixon, A. (2005). Analysis of a rainwater collection system for domestic water supply in Ringdansen, Norrko ping, Sweden. Building and Environment, 40, 1174-1184. doi:10.1016/j. buildenv .2004.10.018
- Worm, J., & Hattum, V. (2006). Rainwater harvesting for domestic
 use. Wageningen: Agromisa Foundation and CTA

جامعة النجاح الوطنية

كلية الدراسات العليا

الحصاد المائي من أسطح المباني للتخفيف من النقص المائي المنزلي في فلسطين

إعداد

ساندي مفلح غازي علاونة

إشراف

د. سمیر شدید

قدمت هذه الأطروحة استكمالا لمتطلبات الحصول على درجة الماجستير في هندسة المياه والبيئة، بكلية الدراسات العليا، في جامعة النجاح الوطنية، نابلس- فلسطين.

الحصاد المائي من أسطح المباني للتخفيف من النقص المائي المنزلي في فلسطين إعداد ساندي مفلح غازي علاونة إشراف د. سمير شديد

الملخص

الماء عامل رئيسي للتنمية المستدامة. في المناطق الجافة وشبه الجافة، أصبح الماء شحيحاً في كميته سيئاً في نو عيته يرجع ذلك إلى الطلب المتز ايد على المياه للاستخدامات المختلفة كالاستخدام المنزلي مثلاً. هذا الوضع جعل هناك حاجة ملحة للبحث عن موارد مائية جديدة ومستدامة (مثل حصاد المياه من أسطح المباني). تهدف هذه الدراسة إلى تقدير الفجوة بين العرض والطلب على المياه للاستخدام المنزلي في مختلف محافظات الضفة الغربية وتقييم إمكانية الاعتماد على الحصاد المائي من أسطح المباني لجسر هذه الفجوة. إضافة لذلك، تهدف الدراسة إلى تقييم إمكانية استخدام المياه المحصودة من أسطح المباني للتقليل من مشكلة نقص المياه خاصبة في أكثر المناطق فقراً للمياه المنزلية وفي نفس الوقت أكثرها ملاءمة للحصاد المائي. إضافة لذلك، تقدير كمية المياه المتوقع توفير ها للاستخدامات المنزلية جراء توظيف تقنيات الحصاد المائي من أسطح المباني في مختلف محافظات الضفة الغربية. تعتمد منهجية هذه الدراسة بشكل رئيسي على استخدام برنامج نظم المعلومات الجغر افية و برنامج الاكسل لتقدير كمية المياه المتوقع حصادها من أسطح المباني لمختلف محافظات الضفة الغربية وذلك اعتماداً على الخرائط المكانية المتوفرة لتوزيع المباني والأمطار لمختلف المحافظات. وفِقًا للبيانات المائية المتوفرة في سلطة المياه الفلسطينية للعام 2017، تبلغ الفجوة بين العرض والطلب على المياه المتاحة للاستخدام المنزلي في الضفة الغربية حوالي 32 مليون متر مكعب. بشكل عام، هنالك العديد من الخيارات الاستراتيجية لإدارة مصادر المياه وزيادة الكمية المتاحة وجس الفجوة بين العرض والطلب على المياه للاستخدام المنزلي. في الضفة الغربية وذلك بسبب عدم موثوقية التزود من المصادر التقليدية (المياه الجوفية على سبيل المثال) يمكن الاعتماد على الحصاد المائي من أسطح المباني لجسر هذه الفجوة. تظهر نتائج هذه الدر اسة أن كمية

المياه التي يمكن حصادها من أسطح المباني في الضفة الغربية حوالي 37 مليون متر مكعب. بالتالي، فإن الاعتماد على الحصاد المائي من أسطح المباني يمكن أن يؤدي إلى جسر الفجوة بين العرض والطلب على المياه للاستخدام المنزلي في محافظات طوباس، سلفيت، رام الله والبيرة والقدس. إضافة لذلك، فإن توظيف الحصاد المائي من أسطح المباني في المناطق الأكثر ملاءمة للحصاد المائي يمكن أن يحصد ما يقرب من 89% من إجمالي كمية المياه المحصودة من أسطح المباني في الضفة الغربية. أخيراً، يشكل توظيف تقنيات الحصاد المائي من أسطح المباني في المناطق الأكثر ملاءمة للحصاد المائي يمكن الملائمة للحصد المائي لاستخدام المنزلي حوالي 25% من أجمالي كمية المياه الوقت الملائمة للحصد المائي للاستخدام المنزلي حوالي 53% من أجمالي كمية المياه التي يمكن حصادها من أسطح المباني في الضفة الغربية. هذه الدر اسة ستسهم في مساعدة أصحاب العلاقة لتبني تقنيات الحصاد المائي من أسطح المباني للتقليل من الفجوة بين العرض والطلب على المياه للاستخدام المنزلي وخاصة في المناطق الأكثر فقراً للمياه في الضفة الغربية.